
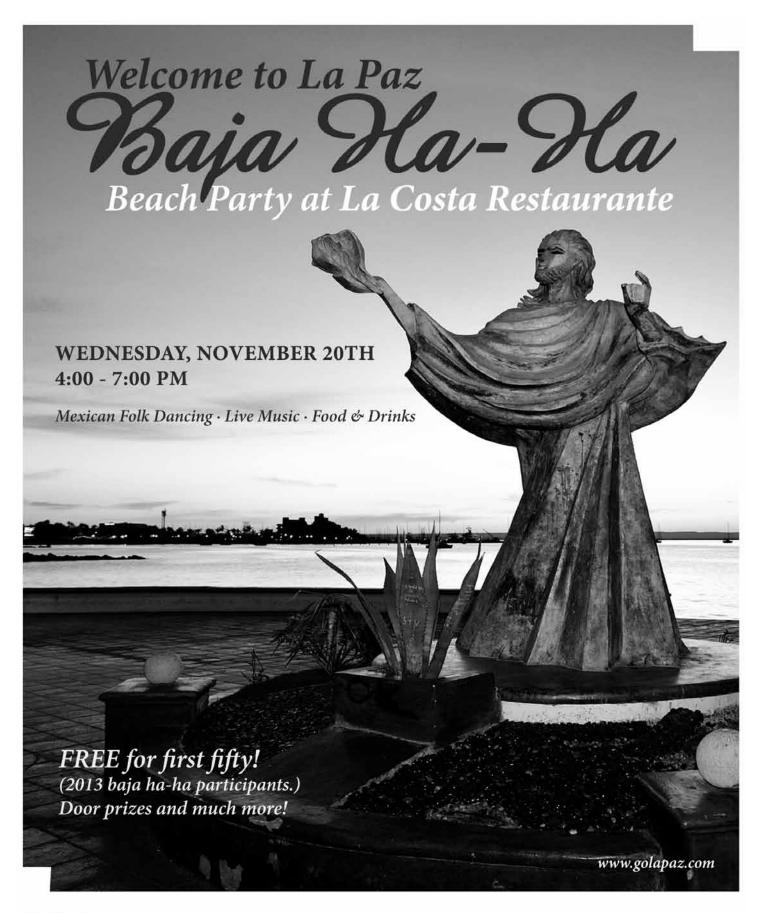
FIRST TIMER'S GUIDE TO A FX ICO

















Latitude 38's FIRST TIMER'S GUIDE TO MEXICO



Produced by the Latitude 38 staff, who remind you to 'keep in touch' during your travels.

We encourage you to email us with reports — and photos! — about interesting places you visit, or letters about issues of interest to other cruisers.

Email: andy@latitude38.com

Digital photos can be attached to emails (resolution should be 300 dpi or higher).

Phone: (415) 383-8200, ext. 112

Fax: (415) 383-5816

www.latitude38.com www.baja-haha.com www.pacificpuddlejump.com

Acknowledgment: In addition to insights from the *Latitude 38* staff, much of the text in this guide was provided by Emily Fagan.

Links to her writing on additional topics can be found at: *roadlesstraveled.us*.

— © Latitude 38 Publishing, LLC, June 2013 —

No part of this booklet may be reproduced without permission from Latitude 38 Publishing.



www.visitmexico.com

Dear Baja Ha-Ha Sailors,

We are very pleased to have this opportunity to support your adventure in Mexico with the 20th Annual Baja Ha-Ha rally, and welcome you to the unique Mexico cruising lifestyle.

Renowned as a haven for the world's most discerning cruisers, Mexico's harbors, marinas and attractions have garnered rave reviews from generations of cruisers and Baja Ha-Ha participants.

During the past 20 years marina facilities and shoreside services for cruisers have improved dramatically, while the warm waters, steady breezes and friendly nature of the traditional Mexican culture have stayed true to their history.

Additionally, due to our ecologically rich environment, you will see amazing wildlife, clean waters, and will have numerous new and rewarding experiences exploring Mexico's coastline. Of course, we would encourage you to also venture inland, where you will discover even more of Mexico's many rewards and attractions.

These features have made Mexico the destination of choice for cruisers from around the globe, including many repeat Baja Ha-Ha participants. Although there's a big world for cruising sailors to experience, many world travelers tell us there is no better cruising grounds on earth than the waters of Mexico.

On behalf of Mexico Tourism, we hope to welcome you soon, and to share with you the magnificence that Mexico has to offer.

My best,

Jorge Gamboa, Director

Los Angeles office of Mexico Tourism

2401 West 6th Street, Los Angeles, CA 90057

FIRST TIMER'S GUIDE TO MEXICO

Preparing to Cruise

The Boat — If you're going to sail to Mexico, the size of your boat isn't nearly as important as the quality. Make sure the boat was designed and built, and has been maintained for open-ocean sailing. While Mexico usually has lighter winds than many sailors prefer, now and then weather conditions can get pretty rough. Hopefully you won't ever find yourself in such conditions, but if you do, you won't want to be trusting your life to a boat designed for lake sailing.

If you own a trailerable boat that wasn't designed for open-ocean sailing, remember that parts of the Sea of Cortez are ideal for trailerboat sailing. Look for the places that have a large number of anchorages close together, which means you'll never have to wander too far from shelter. For those willing to drive farther, Banderas Bay would be another great place for a trailerable boat.

No matter what kind of boat you take to Mexico, check to make sure her basic features, systems, and emergency gear are in good working order. After all, you're better off discovering that the steering cable needs replacement at the dock in California than off Cedros Island at 2 a.m. when it's blowing 30 and everyone is seasick. 'A stitch in time saves nine' is for landlubbers. When it comes to boats, a 'stitch in time' can save 109 at sea. Specialized marine gear is expensive and hard to come by in Mexico. So if your gooseneck fails while you're rounding Cabo Corrientes, you might blow a month of your precious cruising time trying to get it replaced.

If you're unsure how to evaluate the condition of your hull, thru-hulls, steering system and rudder, propulsion system, mast, rigging, sails and other gear, hire a surveyor. It may turn out to be one of the best investments you make.

(Author Emily Fagan offers additional notes on boat preptips later in this publication.)

Gear — Despite the fact that many boats heading to Mexico are loaded down with gear, much of it isn't absolutely necessary. To our mind, the following is the minimum:

EPIRB, Coast Guard-required safety gear, liferaft, dinghy (which may be modified to serve as a liferaft), three appropriate size anchors with appropriate size rode, compass, two GPSs, VHF radio, working sails, a light-air headsail, some kind of cockpit shading, one set of charts and one cruising guide. Add food and water, and you can enjoy a great minimalist cruise.

While we've cruised Mexico in a boat with only the above gear, if you've got money left, it would also be nice to have an electric windlass, depthsounder, radar (which is as important for navigation as it is for avoiding ships in the fog), speed and wind instruments, a top-quality dinghy with an outboard powerful enough to make it plane with two passengers, and an SSB radio.

There's nothing like cold beers and lots of fresh water when cruising in the tropics. While both refrigeration and watermakers are great, remember that in addition to their initial cost, they'll also increase demands on your boat's electrical supply and your maintenance time. We think that both refrigeration and watermakers are worth it, but it's

possible to have a great cruise without them.

Skipper And Crew — If you're the skipper, you need to be fully aware that there are significantly greater challenges to cruising in Mexico than there are in sailing across San Francisco Bay or on a typical weekend cruise from Marina del Rey to Catalina. The biggest of them all is that you have to be self-sufficient. For all intents and purposes, there is no Coast Guard or U.S.-style tow boat service in the more remote and offshore areas of Mexico. You need to assume that you'll be on your own. You need to be comfortable with night sailing, heavy weather sailing, coastal and offshore navigation, anchoring, and handling the fatigue that accompanies the first couple of days at sea.



Kids love the 80-degree water temps of Cabo San Lucas.

It's also important that you know how to respond to problems. What would you do, for example, if you lost your mast, your rudder, your engine's charging capability, your engine or transmission? Have contingency plans for the basic problems.

If you don't have much offshore experience, you should strongly consider bringing along a seasoned mentor for your virgin run from San Diego to Cabo. We had mentoring for our first two trips to Mexico, and it really prepared us for doing it on our own. Not only do you 'learn the ropes' more easily, but the trip will probably be more relaxing and less stressful. And when you're finally on your own in Cabo, you'll have much greater confidence in your abilities.

Before heading south of the border, the skipper and crew should review all the boat's emergency gear and systems, as well as how to reef the sails and how to start and operate the engine. The last is critical, because it would be a shame if the skipper fell overboard and was lost because he/she didn't bother to teach anyone else how to start the engine. It's also wise to post a diagram indicating the location of all the thru-hull fittings.

The skipper and crew should practice putting in single and double reefs, preferably at night at sea. Crew overboard drills should also be conducted under realistic conditions. You'll be anchoring all the time in Mexico, so the whole crew should be made familiar with all the gear and techniques prior to having to set the hook at midnight in Bahia Santa Maria.

If you're crewing on a boat and the skipper hasn't gone over all the basic and emergency systems and procedures, insist that he/she do so.

While many people have singlehanded to Mexico, it's safer—and usually more fun—to have at least one other person along. If your boat is large enough, a third or fourth person often makes the trip down Baja much more of a pleasure cruise. But if there are just two of you making a quick trip from San Diego to Cabo, expect to be wiped out when you arrive at the Cape. After all, the first couple of days at sea are the hardest on even the most experienced sailors, and 12 hours of watches per day will drain anyone.

Insurance — There are two types of insurance you'll want to consider. The first is insurance for your boat in the event that you lose the mast, get blown onto the beach, or get holed by a shrimper. If your boat is in good condition, you shouldn't have any trouble getting it. If you already have it, there's a good chance your insurer will add a Mexico 'rider' for an additional fee. If we had to guess, we'd say about 50% of the boats cruising Mexico have this kind of insurance.

The other insurance you should have is Mexican liability insurance. In the unlikely event you do some damage with your boat in Mexico — run over a *panga* fisherman in the middle of the night, T-bone a shrimper and damage the hull, that kind of thing — you'd better have either plenty of cash on hand or Mexican liability insurance. If not, your boat — and maybe even you — could be impounded.

Liability insurance for Mexico is not expensive, and can be purchased in Mexico or in the States from a broker who deals with boat insurance for Mexico. It's the kind of thing you probably won't ever need, but if you do, you'll be really glad you have it.

 $\begin{tabular}{ll} \textit{Identification, Documents \& Licenses} & - Don't \ go \ to \\ \textit{Mexico} & - or take \ any \ crew \ to \ Mexico} & - \ without \ the \ following: \\ \end{tabular}$

• Passports — Rules now require everyone traveling to and from Mexico, including U.S. citizens, to show a passport to

your first port of entry. After that, you can leave the country by any means and get a new 180-day tourist card when you re-enter. Please note: such *visas can no longer be renewed inside Mexico*.

As we go to press with this edition, we're told that you will soon — perhaps before the 2013 Baja Ha-Ha — be able to apply for a 180-day 'FMM' visa online, and recieve it via regular postal mail before leaving the U.S. or Canada.

If you think you may want to stay in Mexico longterm — for a year or more — you should apply for a Temporary Residency Visa (for one to four years). Be warned that you must apply for this document at the Mexican Consulate *closest to your home address*, and the approval process can take several weeks. We're told that different consulates have somewhat different criteria for determining eligibility.

• *Boat Documents* — Every boat must carry current vessel documentation that proves ownership and port of registry. If your boat is not a U.S. documented vessel, you must carry state registration papers — and ideally a bill of sale and/or other proof of ownership.

If you think you may want to leave your boat in Mexican waters while you leave the country temporarily, you can now apply for a Temporary Import Permit for your boat in advance of leaving home. Apply at this site, <code>www.banjercito.com.mx/</code>, 7 to 60 days prior to departure. Legally, you cannot leave your boat in Mexico without it. If you are unsure how long you will cruise Mexican waters (i.e. possibly longer than six months), it's a good idea to take care of this before you head south.

• Fishing Licenses — In 2008 rules changed regarding Mexican fishing licenses. You no longer need a license for your boat and dinghy. Only individual fishermen need them. If you're caught with fishing gear, but without a license, you'll be liable for fines. It's very unlikely that this would happen, but don't run the risk. While you're in San Diego, licenses — which are good for one year — can be easily obtained from:

Mexican Dept. of Fisheries, 2550 Fifth Ave., Ste. 15 (corner of 4th and Laurel), San Diego, CA 92103; (619) 233-4324. They're not cheap, so catch lots of fish. Online sign-up is now available also at: www.conapescasandiego.org.

• Radio Licenses — In addition to having an FCC ship's station license* for VHF and SSB radio, Ham operators would do well to obtain a reciprocal Mexican

license. You can get one in Tijuana from the Secretaria de Communicaciones y Transportes (1071 Calle 16, Libertad; phone: 011-52-668-29500), but due to recent incidents of violent crime in that border town, we recommend you wait until you arrive at a Mexican port city. (You will need two copies of your U.S. Ham license along with two copies of your stamped Tourist Card.)

*To obtain an FCC amateur radio license you will need to complete form FCC 605, which can be downloaded from the Internet (www.fcc.gov/Forms/Form605/605.pdf). For general requirements and procedures see http://wireless.



Turtle Bay's beach only gets this much use when the Baja Ha-Ha fleet is in town.

re-enter the U.S. So if you ever plan on going home, get that passport — and allow at least six weeks to get it. To be clear, a driver's license and birth certificate are no longer acceptable forms of I.D.

• Tourist Cards — Everyone traveling to Mexico must obtain a Mexican 'Tourist Card' or visa. These can be obtained upon arrival at your first official port of entry, and soon may be available online (see below). When arriving by boat, you'll invariably be given a tourist card that's good for six months at

Get set for the Baja Ha-Ha!

Celebrating 20 great years!

We've got everything to make this your most memorable race yet. Our friendly, knowledgeable Associates are ready to help you with all of your outfitting & rigging needs!



Bellevue, WA - Mike Griffith

13211 Northup Wy. • (425) 641-4065 Mike has 60,000+ miles cruising experience in the South Pacific, Hawaii, West Coast, Canada and Alaska. Many of those miles were singlehanded. He has owned and upgraded the same C&C 38 for over 30 years, and holds a U.S. Coast Guard Masters License.



Long Beach, CA - Holly Scott

251 Marina Dr. • (562) 598-9400 Captain Holly has been sailing all her life and has done so all over the world. She currently holds a 100-ton Masters License and loves to share her knowledge, experience and boating humor.



Portland, OR - Jon Copper

1176 N Hayden Meadows Dr • (503) 289-9822 Jon is a licensed ASA instructor who enjoys offshore racing. An experienced charter captain with a 100 ton masters license, he currently owns a Tartan 10.



Newport Beach, CA - Richard Mahaffay

900 W. Coast Hwy. • (949) 645-1711 Richard has over 49 years of boating experience and is a part-time live-aboard. Richard has owned sailboats and sportfishing boats. For years, he was a boat broker specializing in sailboats.



Sausalito, CA – David Forbes

295 Harbor Dr. • (415) 332-0202 In addition to teaching all levels of boating, David has captained various vessels from 40'-80' throughout the Caribbean, New England, the Mediterranean, and Eastern Pacific. He currently owns a Colgate 26 and is active in the SF Bay Area Racing community.



San Diego, CA – David Eberhard 1250 Rosecrans Dr. • (619) 225-8844 With 32 years of sailing experience and over 4 years of cruising rigging, David is ready to take measurements for all your rigging needs. A live aboard who enjoys cruising, cycling and sailing, he's also built a Roberts 44 in steel.



Alameda, CA - Dan Niessen

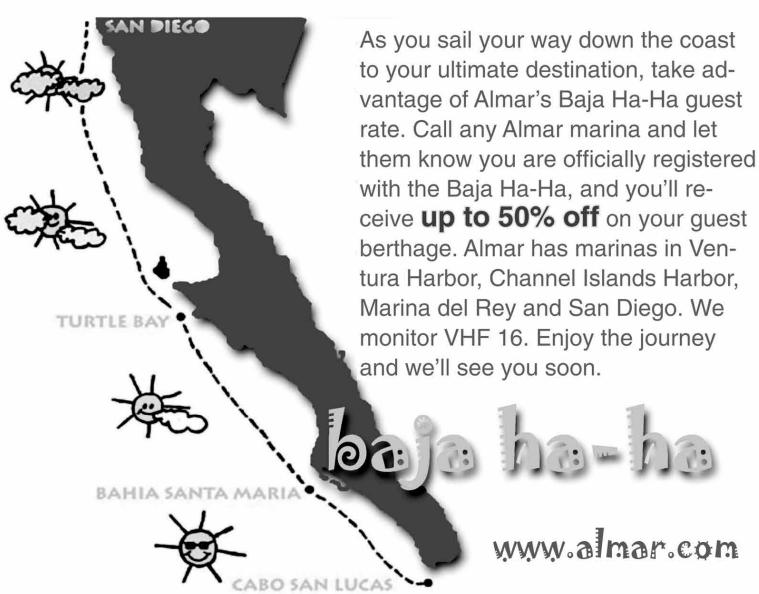
730 Buena Vista Ave. • (510) 521-4865 Dan Niessen currently owns two boats and is an avid long distance cruiser and a certified



Visit our **Stores**, shop online 24/7 at www.westmarine.com or call 1-800-BOATING







fcc.gov/services/amateur/licensing/index.html. Or call (888) 225-5322.

Charts and Cruising Guides — Charts come in many forms: originals, single reproductions, compilations of reproductions, and electronic. The most important thing to remember is that almost all of the charts for Mexico, and many chartlets in older cruising guides, are inaccurate! It sounds worse than it is, but when sailing close to shore in Mexico, your GPS coordinates will often actually have you on the side of a hill or a mile or more inland. We always assume at least two miles of error for charts of anyplace in Mexico,

and constantly double-check our GPS position with radar and depthsounder. (You'll find more on this subject in the following pages.) These days, electronic charts seem to be irresistible. But you always want to have some 'hard copy' backup in case you spill a pitcher of sangria on your computer.

While the cruising guides offer tidbits of historical and cultural information about Mexico, nothing can compare with the informative general tourist guides to Mexico published by Moon Publications and/or Lonely Planet. While a combination of their *Baja Handbook* and *Pacific Mexico Handbook* will do the job, they also offer handbooks for Cabo and Puerto Vallarta. We'd say the first two, at about \$15 each, are 'must buys' to fully appreciate Mexico.

While lots of folks read trashy novels in Mexico, there are three classic books you shouldn't miss: The Log from the Sea of Cortez and The Pearl by John Steinbeck, and Karl Franz's People's Guide to Mexico. If you're confused by Mexican culture, Franz's book will explain it in a most entertaining manner.

Once You're In Mexico

Necessary Documents — New immigration laws enacted in 2012 now require that all foreign vessels clear in at the first possible port of entry (Ensenada, for West Coast sailors) — not the first one you *choose* to clear at, as was the previous practice. Although we hope to make a special arrangement to avoid this for the Baja Ha-Ha fleet, if you are traveling independently down the West Coast of Baja, you will need to clear at Ensenada.

You'll need to have the current documents and paperwork mentioned above — both the originals and about five copies:


- 1) The original of your vessel documentation with current stamp or state registration.
 - 2) Passports for the entire crew.
 - 3) Proof of Insurance mostly only required by marinas.
- 4) Fishing Permits even if you're just carrying fishing gear.
- 5) Mexican Tourist Cards ideally, you will obtain these online in advance of departure (if that service is activated by then). Otherwise, pick them up at your first port of entry.
 - 6) Crew List see the form at the back of this booklet.
- 7) Notorized permission letter for children who are minors if they are not accompanied by *both* their parents *muy importante!*
- 8) Letter of Authorization if a captain is to be left in charge of the boat (in conjuction with the Temporary Import Permit discussed above).

Clearing Into and Out Of Mexico Today — Other than the fact that you now have to clear at the first possible port

of entry, the actual clearing-in procedure is essentially the same as it's always been. You visit the port captain to get papers clearing your boat into the country. Then you visit immigration to get a tourist card/visa for each member of your crew (if you don't have them already). Finally, you visit aduana to get your boat's 10-Year Temporary Import Permit (in ports where it is offered).

In busy ports like Cabo San Lucas and Puerto Vallarta, you can use a ship's agent for a fee to save you time. Expect that it will take all day or even overnight, and it can't be done on weekends or holidays.

Do not lose your ship's clearance into Mexico, the Import



Appearance counts with officials.

Permit, or your visa. These are all valuable documents that should be kept with your passport.

The New 'Domestic' Clearing Rules In Mexico — If this will be your first time cruising in Mexico, you have no idea how lucky you are that the rules for 'domestic clearing' have changed. In the bad old days — meaning before April 19, 2005 — it took a lot of time and money to clear out of one port captain's district and into another port captain's district. It involved going to the port captain, immigration, aduana (customs), sometimes to a bank, and back to the port captain. If the port captain required you to use a ship's agent, it could cost you over \$100, and take all day. And then you'd have to do it all over again at the next port — even if it was only 10 miles away. It was a tremendous waste of cruiser time and money, and much disliked.

Clearing Into and Out Of Domestic Ports — If you are going from one port captain's district to another within Mexico — such as from Cabo to La Paz, Mazatlan to Puerto Vallarta, etc. — the new clearing procedure is much easier, quicker, and less expensive than before. All that's required is that you "inform" the port captain of your arrival or departure. Depending on the port captain, this can mean slightly different things.

Some port captains still require that you stop at their office and give them the basic information — such as boat name, size, document number, list of crew, and such. But that's it. It shouldn't take much more than five or 10 minutes, and unlike before, there is no charge and you shouldn't have to use a ship's agent.

Since port captains aren't getting any money for doing this work, many are allowing marinas to keep logs of the arrivals and departures of boats for them. This also constitutes

"informing" the port captain. In these cases, you once again would provide the basic information about your boat and crew. If you are renting a berth in a marina, usually there is no charge. If you're an anchor-out using the marina's log, you might be charged a couple of bucks for that service.

So yes, there still is a little work to do to clear into and out of domestic ports, but it's very little, shouldn't take much time, and is entirely reasonable. But again, don't try to do it on a weekend or holiday because the port captain's office will be closed.

Dress To Impress — To a greater degree than in the United States, officials and business people will treat you according to the way you dress and behave. If you dress as if you're an important person, you'll usually be treated accordingly. But if you dress like a bum, don't be surprised if you don't get as much respect as you'd like. It's not the end of the world if you dress in the 'cruiser's uniform' of shorts, faded t-shirt and flip-flops when you visit the office of a port captain or other official, but it doesn't show much respect.

If you're a woman who enjoys wearing sexy outfits or displaying breast augmentation with a skimpy bathing suit, you won't have many problems around tourist areas or resort marinas. But if you visit official offices or venture off into 'real' Mexico, you can expect to be treated with less respect than you might wish. Similarly, although going naked is lots of fun, Mexico isn't the South of France. So only go starkers on your boat when you're anchored way out. If you go naked on the beach, know that 'Mexican eyes' are everywhere.

Weather Issues

Water Temperatures — While there can be spells of cool and cold air temperatures in the Sea of Cortez as early as November, the water temperature normally stays quite warm

temperatures are pleasant year round. While some Northers blow down as far south as Mazatlan, they never invade the sheltered waters of Banderas Bay or the Gold Coast. However, if you like serious warmth in the dead of winter, there's nothing like getting as far south as Zihuatanejo. At midnight one memorable New Year's Eve, we measured both the air and sea temperatures at 80°. The skies almost always seem to be blue in Z-town.

Nasty Weather — While the sailing winds in Mexico are normally light and benign during the prime cruising season between November and June, there are some notable exceptions. The Pacific Coast of Baja is periodically subject to strong winds from the north, northwest and east, as well as 'Pineapple Expresses' from Hawaii.

The Sea of Cortez can also be dangerous from November to March, as Northers howl down from the States on a semi-regular basis. It's not uncommon to have 40 or more knots of wind during a Norther. But the wind isn't the problem that the short and steep seas can be. When there's a Norther blowing, you want to be holed up in a snug anchorage, not crossing the Sea of Cortez. Thank goodness for modern weather forecasting.

The number of Northers during any given winter can vary tremendously. Sometimes they seem to come almost one after the other. Other years there are hardly any at all.

Hurricanes — The hurricane season in Mexico is generally considered to be from June 1 until October 31. During the last 50 years there have been a handful of Mexican hurricanes in the month of November, none of which would have affected cruisers. There was, however, one nasty hurricane in the middle of December — so you never can tell. And there have been several hurricanes in late May.

In the summer hurricane season, most boats on the mainland are tucked tightly into marinas and therefore quite safe. In fact, in the last 30 years, we can't recall any boats being damaged in mainland marinas from Mazatlan south.

While cruising pretty much shuts down on mainland Mexico during the summer months, many folks continue — and love — cruising the Sea of Cortez. The Sea gets visited by a hurricane about every other year, but only rarely do they affect cruising boats. However, the summers of '92 and '93 were the worst in about a quarter century, and many boats were damaged at La Paz and Puerto Escondido, with a few more in the water at San Carlos. However, the most vulner-

able marinas in La Paz have been shored up. So, if you're in a marina in Cabo, La Paz, or San Carlos, we think the odds are much in your favor. If you leave your boat anchored out, all bets are off.

The farther up in the Sea you get, the greater the chance that an approaching hurricane will fizzle out before reaching you.

If you want to be an authority on Mexican hurricanes, go to: http://weather.unisys.com/hurricane/index.html. This site has all the data, plus a color-coded chart showing the windspeed and path of every Mexican tropical storm and hurricane since 1949.




Another perfect day in Mexico? Perhaps, but it's important to keep abreast of local and long-range weather forecasts.

as late as early December. We once recorded 88° at Isla Partida during Thanksgiving. After that, the water temperature cools rapidly and dramatically, so forget swimming without a wetsuit from La Paz north until March or April.

The bottom line is that the best times to cruise the fabled Sea of Cortez are the spring and fall. Winter is too cool for those who enjoy water sports and are looking for a great tan. Summer is very, very warm in the Sea — in fact, August and September are hot as Hades — but some folks still love it.

South of Mazatlan or Puerto Vallarta, the air and water



Voted best Marina in Mexico

Services:

Additional Services:

- · Electrical service, 110/30 amps
- · 220/50 amps, 3 phase 100 amps and 3 phase 480v
- · Crystal Clear Potable Water
- · Cable TV
- · Garbage Collection
- · Pump out Station
- · Fire Fighting Boat Protection
- · 24 Hrs. Security
- · Computerized gate access

- · Vallarta Yacht Club
- · Special area for marina guests
- · Restrooms
- · Lockers
- · Showers
- · Pool and jacuzzi
- Free access to all the facilities of our 5 star hotel
- · White sand beach
- · Dive tank refilled
- · Propane refill
- · Launch ramp

World Class Marina www.paradisevillage.com



CONTACT US: marina@paradisevillagegroup.com

Phone & fax from U.S. 011-52-322-22-66728 · GPS Coordinates: 105° 17.9 W 20° 41.2 N

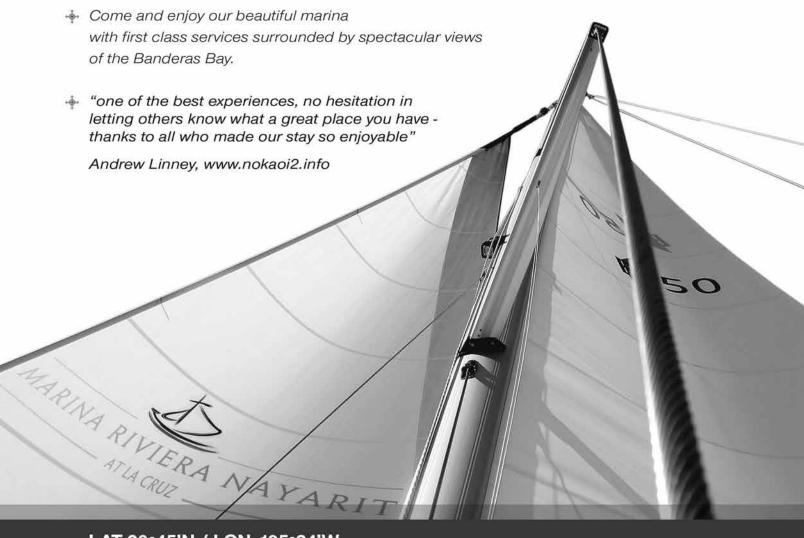
Vallarta Yacht Club



MORE THAN 340 VESSEL CAPACITY (30-400 Ft)

FUEL STATION - DRY DOCK - 150 TON TRAVELIFT - YACHT CLUB





LAT 20°45'N / LON. 105°24'W

Marina Riviera Nayarit, Marlin 39-A • La Cruz de Huanacaxtle, Nayarit, MX 63734 • harbormaster@marinarivieranayarit.com Tel. (329) 295.5526 • Cel (322) 205.7467 • www.marinarivieranayarit.com In the summertime, the Sea of Cortez is also subject to *chubascos* — brief storms with winds that often blow at close to hurricane force. In the fall of '97, a number of cruising boats were driven ashore at Puerto Escondido by a *chubasco*.

Staying In Touch

If you're one of those people who likes to stay in touch with your family, friends, and business, there are many ways to communicate back to the States.

Cell Phones — If you like to hear voices, some companies now offer relatively economical 'North American Plans' for your cell phone that are good for the U.S., Mexico, and Canada. Shop around and read the small print. Coverage is surprisingly good in the more populated coastal towns and even some remote areas, although offers of such plans seem to change often.

Satellite Phones — If you like to hear distant voices while at remote anchorages, a satellite phone is the answer. The Iridium works all over the world, but the sound quality isn't always the best. This year we began testing the new Spot Global phone. It has coverage in most land areas of the world, including Mexico and Central America. But if you might sail to Hawaii or the South Pacific, be advised that there are gaps in its mid-ocean coverage.

Email — The most popular communication innovation to hit the world of cruising since shouting is email via SSB radio, enabled via either SailMail or Winlink services. Every cruiser who uses these systems will tell you that they are a godsend. They do require a significant investment in setup, in terms of the radio and a Pactor modem, but cruisers consider them a terrific value. They are good not only for staying in touch, but also for ordering parts and making reservations at marinas at which you're about to arrive.

Wireless — More and more marinas, and even anchorages, are getting wired for relatively high-speed wifi Internet.

Internet Cafes — You can find these all over Mexico, and they are important if you want to send documents that are too long Winlink and SailMail or photos. But they aren't cheap.

Warning! One of the great reasons to go cruising is to get away from the overload of information. While trying a 'no money month', why not try an '*incommunicado* month' too?

Miscellaneous


Guns — There are reportedly dozens of Americans in Mexican jails because they brought guns or bullets into Mexico. Given Mexico's history with revolutions, *banditos* and drug cartels, the government shows little mercy on those who violate their strict laws. We've never brought guns or bullets to Mexico, and we never felt as though we needed them.

Drugs — Messing around with any amount of illegal drugs in Mexico is foolish and can be very dangerous. While the overwhelming majority of Mexicans are kind and friendly, this doesn't apply to drug dealers and runners.

Even buying a little pot for personal use can be risky, as

there is always the possibility you're dealing with the wrong kind of people and/or are being set up. It was reported several years ago that the Mexican legislation passed making it legal to possess very small quantities of certain drugs for personal use. However, when we asked police in several different cities to confirm this, they knew nothing about it. Our advice is never to allow any illegal drugs on your boat.

Cruiser Code Of Conduct — If there were one, it would be based on the Golden Rule and the Caribbean motto: "Take



Caleta Partida is a must-see anchorage in the Sea of Cortez.

only photos and leave only footprints."

Getting Wild And Crazy — Just about everybody needs to get wild and crazy from time to time. Fortunately, in any large Mexican tourist area there are designated bars where Americans can get drunk and behave like complete idiots. Our post-Ha-Ha favorite has always been Squid Roe in Cabo, where the staff relentlessly encourages everyone to get bombed, do lascivious things with consenting partners, and generally misbehave in a controlled environment. Caution: Do not try this behavior in an authentic Mexican cantina. In fact, do yourself a favor and avoid real cantinas.

With that intro from the **Latitude 38** staff, we'll turn to the advice of cruiser **Emily Fagan...**

Thoughts on Mexican Culture

All it takes is one provisioning run to realize that you're not in Kansas any more, and it can be quite a culture shock. Mexicans are a wonderful, outgoing, friendly and exuberant people, and their warmth is infectious. But their traditions, ways of doing things, history and ethnicity are very different from what we are used to in in the U.S. and Canada.

Learning Spanish — One of the best things I did to prepare for cruising in Mexico was to take some conversational Spanish classes at my local community college. I took three semesters and have found it has not only made it easier to get around and find things, but it has enriched my time in Mexico. I have gradually reached a point where I can listen to the thoughts of these fine people in their own language.

Although three semesters taught me almost all the verb tenses and lots of vocabulary, learning to actually hold a meaningful conversation is still an ongoing process for me. However, the conversation in which the pizza store guy in Loreto explained the Mexican presidential election process to me, the day the canvas lady in San Carlos told me all the ups and downs she has faced as a professional boat service person in a man's industry, and the time the fuel dock guy in Manzanillo told me about the keys to enjoying a long marriage, all stand out as true highlights of this crazy cruising experience. If you won't be starting your cruise for a few years, sign up for a Spanish course today, and keep taking it until the day you leave. By the way, I have met many cruisers trying to learn Spanish from courses on CD like Rosetta Stone. But I haven't met anyone who learned Spanish this way.

Navigation Issues

Navigation in Mexico with a modern electronic chartplotter and radar overlay is a cinch. All the cruising guides give GPS waypoints for major obstacles and anchorages. Sean Breeding and Heather Bansmer, authors of the popular Sea of Cortez: A Cruising Guide and Pacific Mexico: A Cruising Guide, include a table at the end of each book that lists the suggested waypoints with logically named labels and descriptions. Entering these waypoints into your chartplotter turns cruising Mexico into an easy paint-by-numbers affair.

As mentioned above, the survey data used to create the chartplotter charts (Navionics and others) is something like a century or more old, and although the contours are usually correct, the data are often offset from the real GPS coordinates by as much as a mile or so.

Whenever we approach an unknown anchorage we turn on the radar to see how accurate the chartplotter is. Fifty percent of the time it is right on. The rest of the time it is usually just offset to one side or the other and it is easy to see where you should go and what to avoid.

Before setting out, we purchased *Pat Rains' Mexico Boating Guide* and *Charlie's Charts of Mexico* by Charles and Margo Wood, as well as the two books by Bansmer/Breeding. All four were useful, and we were glad to have each one on board, as they offer different perspectives. *Charlie's Charts* reflects an earlier age of cruising but is completely up to date. Pat Rains gives down-and-dirty practical advice. Bansmer/Breeding paints a vivid picture of what you will find in each anchorage. We relied on Rains and Wood for the San Diego-to-Cabo



Dolphins are a common sight both offshore and in the Sea of Cortez.

passage. We used Rains, Wood and Bansmer/Breeding on the Pacific coast and used Rains and Bansmer/Breeding in the Sea of Cortez.

Weather Prediction — We have found the weather in Mexico to be generally benign and the bad weather predict-

able well in advance.

Our preferred method for weather prediction is the internet. We have had internet access from the boat at most

locations, relying primarily on our USB modem from TelCel (more on acquiring one later in this guide). On the trip south the only place without Internet via TelCel is Cedros Island. Once south, the only place where there is no internet access (and you really could use it for weather forecasting) is from Isla Espiritu Santo north to just south of Ensena-Candeleros) in the



da Blanca (Bahía Fishing in Mexican waters can be excellent, but sometimes you get surprises.

Sea of Cortez and from north of Isla Coronado farther north to Bahía Concepción, also in the Sea of Cortez. These are both long stretches of excellent cruising grounds, so after a few days at anchor when your downloaded weather data is out of date, it becomes necessary to rely on SSB radio broadcast forecasts from amateur meteorologists (more about that below) or some other method of obtaining weather information. If you can understand rapid-fire Spanish full of wave heights and wind speeds, the port captains periodically broadcast weather forecasts on the VHF radio on channel 12 or 14 (they are announced first on Channel 16 and come mid-morning and mid-afternoon).

The key to all the internet weather websites is to add 5 knots to the wind speeds and a few feet to the wave heights, especially in the Sea of Cortez where predicted, pleasant sounding 15-knot winds may be 20 with gusts to 25, accompanied with short steep waves — not fun.

San Diego to Cabo San Lucas Passage Websites:

- http://www.sailflow.com Gives high resolution graphic images of the Pacific side of Baja that are are accurate if you add 5 knots to the wind speed for good measure.
 - http://www.passageweather.com—There is a page for Baja California that shows the conditions on the Pacific side of the Baja peninsula. The time is given in UTC (Greenwich Mean Time). Rather than worrying about time zones and being exact, I simply subtract 6 hours to try to keep it simple and easy reading these charts, as the forecasts are given for 3, 6, 9 and 12 a.m. and p.m. You really need to study each time-stamped chart

carefully to figure out what conditions to expect.

• http://www.wunderground.com/blog/Geary/show. html — From amateur SSB weather broadcaster Geary (see below), this site gives 3-day forecasts for each major anchorage on the Pacific side of the Baja peninsula. The posts are not always up to date.

MARINA MAZATLÁN THE LEAST EXPENSIVE MARINA IN MÉXICO!

For the dates June 1st through October 31, 2014 (5 MONTHS)

Any size boat for just 24 cents per foot, per day

(metered power extra)

Make your reservation now!



www.marina-mazatlan.com



For all reservation and details Contact: atec@marina-mazatlan.com

Phone: 011 52 669 916 77 99 Phone & fax: 011 52 669 669 2937

Real Estate

www.marinamazatlan.com.mx

468 slips from 30 to 260 feet length 125/250 V 30, 50, 100 Amps.

SUMMER RATES: Valid from June 1, 2014 until OCT. 31, 2014

U.S. DOLLARS PER FOOT PER DAY

SIZE OF BOAT	0' TO 41'	42' TO 60'	61' TO 90'	90' OVER
TIME OF STAY				
01 TO 07 DAYS	\$ 0.80	\$ 0.85	\$ 1.10	\$ 1.20
08 TO 29 DAYS	\$ 0.55	\$ 0.60	\$ 0.80	\$ 1.13
30 TO 90 DAYS	\$ 0.40	\$ 0.45	\$ 0.50	\$ 0.73
91 DAYS OR MORE	\$ 0.36	\$ 0.40	\$ 0.45	\$ 0.55

MINIMUM CHARGE 30 FT. MAXIMUM OVERHANG ALLOWED BASED ON LOA 10%. RATES, IN U.S. DOLLARS, DO NOT INCLUDE 16% TAX.

Harbor Master: Jaime Ruiz email: jaimeruiz@marina-mazatlan.com





vintage-marina.com

Like us on Facebook at: "VINTAGE AND CHANNEL ISLANDS MARINAS"



INSURING YACHTS FOR OVER 50 YEARS

Providing Cruisers and Racers All Over the World with Prompt, Reliable Service since 1959

O Seattle 800-823-2798

Contact Us for a Quote

Exclusive

MARINERS Odyssey® Program

Mexico South America

South Pacific

Caribbean

Mediterranean

Racing Sailboat Program

Transpac

Pacific Cup

PV / Cabo Races

Caribbean Regattas

www.marinersins.com

N. California boomeins@aol.com 800-853-6504

> L.A./Orange Co. • 800-992-4443

San Diego 800-<u>639-0002</u>



QUALITY COVERAGE AVAILABLE IN MEXICO

Mariners Insurance Mexico offers insurance programs for health, homes, autos, motorcycles and yachts in Mexico.

www.marinersmexico.com

* Mariners Insurance Mexico is an Affiliate Company *
Corporate Office: 206 Riverside Ave., Suite A, Newport Beach, CA 92663 / Ins. Lic. #0D36887

Puerto Vallarta 52-322-297-6440 c

East Coast Bradenton, FL 800-914-9928

Mainland Mexico Weather Websites:

- http://www.passageweather.com There is a page for California to Mexico that offers wind and wave forecasts. Subtract 6 hours from UTC to get approximate local time.
- ${\color{blue} \bullet http://www.passageweather.com/download.htm} {\color{blue} -} {\color{blue} \text{The California-to-Mexico forecasts are available for download if} }$
- you have a slow internet connection. These are also useful to download if you are going to lose internet access in the next few days.
- http://www.magicseaweed.com Offers wind and swell forecasts similar to passageweather.com.
- http://www.weather.solmatesantiago. com/forecasts.html—Posted by amateur meteorologist Stan from Manzanillo Bay, there are separate links for each region of Mexico including the Tehuantepec. The posts are not always up to date.
- http://groups.yahoo.com/group/southbound group/
- This "Southbound_Group" is resident at *Yahoo.com*, and is an excellent resource for info on cruising between Mexico and Peru.

Sea of Cortez Weather Websites:

- http://www.sailflow.com Gives high resolution graphic images for the Sea of Cortez that are accurate if you add 5 knots to the wind speed for good measure.
- http://www.passageweather.com There is a page for the Baja Peninsula offering wind and wave forecasts
- http://www.bajainsider.com/weather/baja-weather108. htm This gives a nice synopsis, including sea temperature (SST tab), and there is a ton of other information about Baja elsewhere on the website.

Sea of Cortez — Mainland Crossing Websites:

The Northern Crossing of the Sea of Cortez is between (approximately) Bahia Concepcion / Punta Chivato / Santa Rosalia on the Baja side and Guaymas and San Carlos on the Mainland side.


- http://www.saildocs.com/southerncrossingforecast From Stan in Manzanillo Bay, the Southern Crossing forecast. It is not always up to date.
- http://www.saildocs.com/northerncrossingforecast From Stan in Manzanillo Bay, the Northern Crossing forecast. It is not always up to date.
- http://www.wunderground.com/blog/Geary/show. html—From amateaur SSB weather broadcaster Geary (see below), this site gives 3-day forecasts for the northern and southern crossings including the wind conditions on each side and in the middle. Posts are not always up to date.

SSB Broadcasts — There are several amateur weather forecasters who give their predictions on various SSB radio nets. Geary, who is located in Bahía Concepción in the Sea of Cortez, broadcasts on the Sea of Cortez-focused Sonrisa Net. Much has been written about weather guru Don Anderson. Sadly, he passed away in 2012. The volunteer work of these men and others has been extremely generous and they take their self-assigned jobs very seriously.

Geary's three-day forecasts for the passage down the outside of the Baja peninsula (San Diego to Cabo) and the two Sea of Cortez crossings (north and south crossing) are all excellent. However, he does not offer a prediction beyond

today for any of the areas inside the Sea of Cortez. He posts the broadcast on the internet as well. (See above website listings.)

Due to time constraints on the air, forecasters have to generalize a lot, lumping many miles over many hours into a single "15 knots NNW" kind of statement. When I have



Agua Verde, in the Sea of Cortez.

internet available, I find it much easier to look at pictures of the Sea of Cortez or of Mainland Mexico showing wind speeds and directions in a graphical form to get an idea of what will be happening in my particular little spot. Especially in the Sea of Cortez where the wind wraps around the towering mountains, changing its direction and intensity with every mile it traverses, a single wind speed and direction forecast can't tell the whole story.

We also like to get a general weather prediction for the air temperature, humidity, sunshine and rain. We use:

- http://www.weather.com
 Other websites that can be useful:
- http://www.grib.us a free downloadable application that allows you to manipulate GRIB files. Windows only.
- \bullet http://www.buoyweather.com a subscription-based marine weather predictor.
- \bullet http://www.predictwind.com a subscription-based marine weather predictor
- \bullet http://www.wunderground.com a general weather forecasting website
- http://www.ssec.wisc.edu/data/us_comp/us_comp.html
 Gives a rad___ar overview of the most recent conditions
- http://www.atmo.arizona.edu/products/wximagery/usir.html Gives a radar overview of the most recent conditions

Tides & Lunar Calendar— Tides generally run less than 6 feet in most of Pacific Mexico except in the far northern Sea of Cortez, where they can be a lot more (few cruisers venture to that area).

- \bullet http://www.tide-forecast.com Has a good graphic layout that shows where in the tide sequence you are right now.
- http://www.tides4fishing.com/mx An alternative tide forecasting site that includes solar/lunar and other info too.

It is nice to know how much moon you will have on an overnight crossing. This website detects where you are from

your IP address and generates a lunar calendar for the month. It also lets you put a red pinpoint on any location in the world and then create a lunar calendar for the month:

 ${\color{red}\bullet}\ http://www.kwathabeng.co.za/travel/moon/full-moon-calendar.html}$

Sailing in Mexico

The best sailing in Mexico is north of Cabo Corrientes: in the Sea of Cortez, in Banderas Bay (Puerto Vallarta area), and in the "crossing zone" between Cabo San Lucas, La Paz, Mazatlan and Puerto Vallarta. South of Cabo Corrientes — the Gold Coast (Costa Alegre) and south to Zihuatanejo — has very light wind and it tends to run parallel to the coast, making it either right on the nose or dead astern as you sail between those anchorages.

We have sailed about half of the time that we have been in transit north of Cabo Corrientes and 10% of the time south of there.

This translates to somewhere around 5-10% of all the miles we have covered as the crow flies. In order to sail in Mexico you have to be willing to tack, to sail dead downwind and to sail at 2 or 3 knots. Romping sailboat rides in 15-knot winds on flat seas are not common, but they can be found. One of the best ways to do that kind of sailing is to daysail. Our favorite places for daysailing have been Manzanillo Bay, at the south end of the Costa Alegre (Gold Coast), Loreto Bay between Isla Carmen and the Baja peninsula north of La Paz in the Sea of Cortez, Acapulco Bay, and the Bahías de Huatulco. Banderas Bay (Puerto Vallarta) is reportedly another good spot. In any of these places you will likely be the only boat out daysailing.

Fishermen's "long lines," or nets, crop up in certain places. We have seen one in the Sea of Cortez, five or six in the Isla Isabel / Mazatlan area, one south of the penal colony islands Islas Marias outside Banderas Bay, and one on the Gold Coast south of Cabo Corrientes. They are marked by some kind of buoy at each end, and these end buoys are a few hundred yards or a few miles apart. The two end buoys may have a flag on them and may have a second smaller buoy floating nearby. Reports from people who have sailed into them are that you can cut them fairly easily with a knife.

The VHF radio is an experience unto itself in Mexican waters. The fishermen go crazy on channel 16, especially out at sea late at night. They whoop and holler and whistle at each other. They hold the mic way too close and yell into it in very fast and excited-sounding Spanish. I asked a Bolivian cruiser what the heck they were saying, and he said he couldn't understand them either and that they have their own jargon. Sometimes they hold the mic to their radio speakers and play songs on Channel 16.

Sometimes they make animal sounds and other weird noises. In between, the cruisers hail each other and the freighters and cruise ships hail the port captains, all sounding very formal. I once heard a Mexican voice say in Spanish, "This channel is for serious mariners, not animals." To which the reply was a loud chicken squawk and then silence. Channel 22 is the channel cruisers use to hail each other when not underway, and many busy anchorages host morning nets on Channel 22.

Emily's Thoughts on Boat Preparation

If you are outfitting a boat for cruising, I hope this section offers some food for thought and sparks some ideas. We have found that it is easy to get caught up in a mindset of

never-ending boat projects to the point where the projects overshadow the cruising. Starting north of the border with a slew of upgrades, it is really tempting to continue taking on huge boat upgrade projects in Mexico. In addition, things break, and suddenly The Boat turns into a 50-hour-a-week job with no time left for sightseeing and enjoying Mexico itself. Soon frustration sets in. "When do the boat projects end and the cruising begin?" one friend asked me in jest, but not really joking. Here are some thoughts I've had about some of the most popular upgrades:

Solar Power and Watermakers for Marina-based Liv-

ing — If you are going to be in Mexico for just a season or two, and you have the budget to spend 50% or more of your time in marinas, you may be best off skipping the watermaker and solar panels. These are two huge, complicated, expensive projects that will only help you when you are anchored out, and in reality, how many nights will that be? For a lot of people the time spent anchoring out is just a few weeks in the Sea of Cortez, a few days here and there between La Paz, Mazatlan and Puerto Vallarta, and a few weeks on the Gold Coast. The \$10-15,000 outlay for a watermaker and solar power/arch setup might be much better spent at the swank resort marinas and on trips inland to Mexico's famous landmarks. Doesn't sitting in a hot tub or visiting the extensive but distant Mayan ruins and dramatic landscapes sound better than overseeing a worker installing your upgrades, or worse, doing it yourself?

If you stay at a marina for a few weeks and are then in transit for a week or two before settling into the next marina, a Yamaha or Honda 2000 generator will keep the batteries happy on days you don't use your engine, and a large alternator will top them off when you motor between anchorages. If you have good-sized water tanks you can manage with onboard water from the last marina stop.

Some of the happiest cruisers we've met are people who didn't install these expensive items. The water at the marinas is usually (but not always) good.



It's smart to always carry small bills. Twenty pesos = roughly \$2.

If in doubt, you can always filter the water at the dock with a 1-micron filter and a carbon filter in series, or you can add a carbon filter at a sink onboard. If you are fussy about drinking water it is easy to stock up with bottled water in gallon containers, as it is carried in even the tiniest one-room stores.

US camping stores sell collapsible water jugs in 2.5- and 5-gallon sizes. Grab a few of these before you set out and you can increase your onboard water supply without having to store the bottles on deck when they're empty.

BAJA HA-HA

BROUGHT TO YOU BY THESE OFFICIAL SPONSORS



WWW.BAJA-HAHA.COM

The Rally Committee encourages you to patronize the advertisers who make this event possible – and take advantage of their Baja Ha-Ha Specials! (Turn the page for more.)

Your Yacht Club South of the Border



Home of the Banderas Bay Regatta

Vallarta Yacht Club

http://vallartayachtclub.org http://banderasbayregatta.com Everything you need from a full service yacht club.

Nautical Books, Software, Charts and more!



WAYPOINT

621 - 4th St., Oakland, CA

www.waypoints.com • (510) 769-1547



Standing and running rigging, lifelines, furlers, winches, headsail poles, main slider systems, windlasses,

Since travelers, wire terminals, blocks and more...

Expert advice for selection and installation.

www.riggingandhardware.com (508) 992-0434 • sail@riggingonly.com

ICOM

Award-winning Marine Communications Equipment

Handhelds • Mounted VHF • SSB • AIS

Visit one of our many West Coast dealers www.icomamerica.com/marine

BAJA HA-HA MELTING POT

One look at the Ha-Ha XX entry roster at www.baja-haha.com shows you that boat types in this year's fleet were as varied as ever, and you can bet that the crews who sail them are as colorful as in years past.

In addition to many first-timers, there were plenty of 'repeat offenders' who want to replay some of the fun and great sailing that they'd experienced the last time around. Some full-time Mexico cruisers even sail all the way back to San Diego each fall just to re-do the rally.

If you're new to the event, let us explain that the Ha-Ha is a 750-mile cruisers' rally from San Diego to Cabo San Lucas, with stops along the way at Turtle Bay and Bahia Santa Maria.

You'll find occasional updates about this year's event on 'Lectronic Latitude. Check it out at: www.latitude38.com.

Summer is safe at Paradise



Enjoy your stay with us!

Paradise Village

011-52-322-226-6728 • www.paradisevillage.com marina@paradisevillagegroup.com

SELF-STEERING AND EMERGENCY RUDDERS

auto-helm



SOS Emergency

SCANMAR

Factory Direct

432 South 1st Street • Pt. Richmond, CA 94804
Toll Free: (888) 946-3826 • Tel: (510) 215-2010
email: scanmar@selfsteer.com • www.selfsteer.com



Prepare for the 20th Annual Baja Ha-Ha

at a West Marine store near you!

For more locations near you or to shop online 24/7 visit www.westmarine.com



Almar Marinas

Everywhere you'd like to be www.almar.com





THE CRUISER'S CHANDLERY

2804 CAÑON STREET • SAN DIEGO (619) 224-2733 / (800) 532-3831 FAX (619) 225-9414

www.downwindmarine.com





Let Marina El Cid **Welcome You to Mexico**

A Cruiser's Paradise! www.elcid.com

marinaelcidmazatlan@elcid.com.mx

011-52 (669) 916-3468



New Mexican Liability Program

*Lower Rates * Tender Included* *Short Term Policies Available*

(800) 992-4443

www.marinersins.com See Our Half-Page Ad In This Issue Newport Beach, CA - San Diego, CA Burlingame, CA - Seattle, WA Sarasota, FL - *Puerto Vallarta, MX *Affiliate company dba: Mariners Insurance Mexico

Best Marina in Banderas Bay





MARINA RIVIERA NAYARIT

www.marinarivieranayarit.com 011-52-329-295-5526



The best cruising information for the Sea

> of Cortez and Pacific Mainland Mexico

WWW.BLUELATITUDEPRESS.COM

McDermottCosta

insurance brokers - est. 1938



BILL FOWLER - Marine Specialist (510) 957-2012

Fax (510) 357-3230

bfowler@mcdermottcosta.com

WEEL THE FLEET

Among the important dates to note (on next page) is Latitude's annual Mexico-Only Crew List and Ha-Ha Party, September 4. There, hundreds of potential crew mix and mingle with Ha-Ha boat owners who are looking for extra watch-standers. Get a head start on the process at our constantly updated Crew List site at www.latitude38.com. As many Ha-Ha vets will confirm, the best way to prepare for doing the event in your own boat is to crew for someone else first.

IS THE PACIFIC PUDDLE JUMP IN YOUR FUTURE?

For many cruisers, the next logical step after cruising Mexican waters for a season or more is to hang a right and head west into the Pacific.

We call that annual springtime migration the Pacific Puddle Jump, and report on it heavily in the pages of Latitude 38. Making that 3,000-mile passage is one of the most thrilling accomplishments in the realm of sailing. Learn more about it at www.pacificpuddlejump.com.



Sign up here. Get QR Reader FREE at your App Store.

- Ultra Anchors Ultra Swivels
- Quickline Flat Rope & Reel
 Ultra Trip Hooks
- Ultra Chain Grabs, Ultra Snubbers & Ultra Bridles



www.Quickline.us www.UltraAnchors.us sales@Quickline.us 714-843-6964

The World's Highest Quality Marine Products



Not just a marina - a cruiser's community Your best destination across the Sea...

www.marina-mazatlan.com

011-52 (669) 669-2936 & 2937 jaimeruiz@marinamazatlan.com



Survive Your Dream

ECH,O Tec Watermakers

604-925-2660

www.hydrovane.com

Partner for Baja Ha-Ha 2013



Tourism Board www.visitmexico.com



EVERYTHING SAILING

Todo Vela Mexico

BEST SELECTION IN MEXICO! Harken ~ Marlow ~ Ronstan ~ NE Ropes

Marina Riviera Nayarit ~ Mercado del Mar #29 La Cruz de Huanacaxtle ~ Nayarit ~ Mexico (52) 322-105-4840 (cel) Info@TodoVelaMexico.com

sea bad

Made from recycled sails, collected from sailing communities all over the world.

> We trade bags for sails! Contact christa@seabags.com for info on our sail trade program.



hand-spliced rope

(207) 415-5104 • www.seabags.com

BROUGHT TO YOU BY THESE OFFICIAL SPONSORS





La Paz Hotel Association Welcomes you to La Paz, Enjoy our Baja Ha-Ha Beach Fiesta November the 20th 011-52 (612) 122-4624 www.golapaz.com

A Full Service Boat Yard in Puerto Vallarta 88 ton Travelift • Parts • Service • Repairs

011-52 (322) 221-1800 www.opequimar.com info@opequimar.com



Weather, Email and Voice Solutions.

Satellite Phone Sales and Rentals.

www.ocens.com sales@ocens.com • (800) 746-1462

SAN DIEGO BAY'S



HARBOR ISLAND WEST MARINA

Serving Southbound Cruisers in San Diego Bay for over 40 years www.harborislandwestmarina.com 619.291.6440 CALL ABOUT OUR BAJA HA-HA CRUISER SPECIAL!



TECHNAUTICS CoolBlue Marine Refrigeration

Go Cruising, Not Camping, with High Output Water Makers, Alternators, Wind Gen and CoolBlue Refrigeration.

www.cruiseROwater.com

IMPORTANT DATES

Sep. 4 — Mexico-Only Crew List Party at Encinal YC, 6-9 pm. Preceded by Mexico Cruising Seminar, 4:30 - 6 pm

Sep. 15 — Entry deadline (midnight).

Oct. 19 - Ha-Ha Welcome to San Diego Party, Downwind Marine, 12-4 pm. Ha-Ha entrants only.

Oct. 26 — Pacific Puddle Jump seminar, West Marine, San Diego, 5 pm.

Oct. 27, 11 am - Skipper's meeting, West Marine, San Diego. Skippers only please.

Oct. 27, 1 pm — Ha-Ha Halloween Costume Party and Barbecue, West Marine, San Diego.

Oct. 28, 10 am - S.D. Harbor Ha-Ha Parade.

Oct. 28, 11 am - Start of Leg 1

Nov. 2, 8 am - Start of Leg 2

Nov. 6, 7 am - Start of Leg 3

Nov. 8 — Cabo Beach Party

Nov. 10 - Awards presentations hosted by the Cabo Marina.

Nov. 20, 4-7 pm - La Paz Beach Party. Mexican folk dancing, live music, & more.

> See www.baja-haha.com for a list of additional seminars and special events held by our event sponsors.

ARINA BE LA PAZ

FULL SERVICE MARINA

Conveniently located downtown Tel: 011-52 (612) 122-1646 Fax: 011-52 (612) 125-5900 email: marinalapaz@prodigy.net.mx www.marinadelapaz.com

Don't get stuck hand steering-Get the reliable, powerful wheel pilot!



- QUIET AND DEPENDABLE
- AFFORDABLE
- EASY OWNER INSTALLATION
- · LOW POWER CONSUMPTION

www.cptautopilot.com

831-687-0541

SAN DIEGO'S RIGGING CENTER Proudly serving for over 25 years

We'll get you ready for your next sailing adventure!


PACIFIC OFFSHORE RIGGING

Design consulting . Commissioning . Refits Custom line and hardware

WE SHIP RIGGING WORLDWIDE www.pacificoffshorerigging.com

(619)226-1252





NEW! Western Mexico 13th Edition with Expanded Sea of Cortez Coverage

www.charliescharts.com

harlie's Charts

GERRY --



Travel Guides • Gerry's Charts • Ships Store

PLEASE NOTE:

Correspondence relating to the event can be emailed to andy@baja-haha.com.

Please don't call *Latitude* 38 with questions. The Ha-Ha is a separate operation.

Baja Ha-Ha, LLC

c/o 15 Locust Avenue Mill Valley, CA 94941

WWW.BAJA-HAHA.COM

Please remember to patronize Baja Ha-Ha sponsors.



San Diego's Favorite Cruiser Destination

Harbor Island West Marina



Our marina is a "home away from home" & offers amenities, services and local knowledge that is of particular use to Cruisers.



- 620 Single Slips
- · Outstanding Central Location
- Minutes from Airport
- Easy Access to Marine Suppliers
- · Complimentary Wifi

- · Fuel Dock/Pump Out
- Pool/Spa/Laundry
- · Deli & Dinnerhouse
- Dive Shop & Sailing Academy
- Call or Email Us About our Special Baja Ha-Ha Rate!



- Package/Mail /Fax/Notary
- Guides/maps for local
 Shopping & Restaurants
- · Lending Book & DVD Library
- Information Cruising Mexico

619.291.6440

www.harborislandwest.com marinaoffice@harborislandwest.com





Solar Power and Watermaker for Living on the Hook

— On the other hand, if you are going to anchor out most of the time or are planning a longer cruise to places beyond Mexico that don't have so many marinas, solar power and a watermaker are two awesome upgrades. For us it made sense to get the biggest ones we could.

Our DC fridge and freezer eat up about 100-120 amp hours every 24 hours. Our 555 watts of solar panels tied to a 60 amp MPPT charge controller are just barely sufficient in the winter.

On good sunny days we get anywhere from December/January to 230 amps in June/July. We need to run the engine (with its 100-amp alternator) for a few hours every third or fourth day in the wintertime. This works out fine because that is generally about the time we are ready to move on anyway.

We have met a lot of sailors in Mexico who did not install enough solar power before starting out and decided to add more in Mexico. This isn't easy to do. So if you are considering putting solar power on your boat before starting your cruise, get at least 500 watts, and more if possible.

The panels need to be installed so they are not shadowed and they need to be wired in parallel. Ours are aft of the boom, but they often get a little shade when the sun is on the beam or foreward of the beam. Lashing the boom off to one side often helps. Unfortunately, on some older panels, if as little as 5% of a solar

panel is shaded, it quits working altogether. If the panels are wired in series this knocks out the whole solar panel array. Placing panels near or under radomes, wind generators or the boom will make it very easy for shadows to creep onto one of the panels and severely impair the system. Of course while sailing they often end up tilted away from the sun as well as being shaded by the sails.

Our engine-drive watermaker is rated to produce 38 gallons per hour, but it actually makes as much as 50 gallons per hour. In our research we discovered that most DC watermakers require running the engine to keep the batteries at a high enough voltage for the watermaker to operate well, so getting an engine-driven unit that produces five times more water made sense to us. It was the same price as the more popular DC watermakers that produce 6-12 gallons per hour.

The salty, grubby marine environment requires lots of fresh water to keep things clean. My husband Mark attaches a hose to the watermaker's sample tube so we can hose down the decks while making water (although the water pressure is light). Snorkeling gear and kayaking gear need rinsing after use, and it is nice to rinse off salty feet and salty bodies after swimming. We also have fresh-water-flush toilets. We use about 20 to 30 gallons of water a day.

Anchor & Rode — In Mexico we have been able to anchor in 15 to 25 feet of water almost everywhere, and we put out 120' of chain regardless of the depth because there is usually plenty of swinging room. When a Sea of Cortez Norther or Corumuel or Westerly blows in we let out more chain, often as much as 250'. We thought it was a little crazy when we followed the advice of seasoned cruisers and installed 300' of chain, but we're sure glad we have it now, as we have never dragged. Snorkeling over our 60-lb.

Ultra anchor (and Ultra flip swivel) we have seen a case where the boat pulled the chain in a 360-degree circle around the anchor, and the anchor neatly cork-screwed into the sand. The chain's pattern on the sand was very pretty. I wish I'd had an underwater camera to capture it!

Day-to-Day Life in Mexico

Money — There are lots of places to get the current exchange rate between the Mexican peso and US or Canadian dollar. One site with a historical perspective and current rate is: http://www.x-rates.com/d/MXN/USD/graph120.



U.S.-style supermarkets are becoming common in larger cities.

html. Although in the past few years the exchange rate has hovered between 11 and 13 pesos to \$1 USD, most people use a 10-to-1 exchange rate in their heads when trying to figure out prices on the fly.

The best place to change money is with your debit card at ATM machines located within bank buildings. By using a bank's ATM machine you have someone to go to if the machine doesn't give you your money. (Three different friends have told me a free-standing Mexican ATM machine shorted them their money or gave them nothing at all, and they had little recourse). You can't exchange money with a bank teller unless you have an account at the bank, and the money changers on the streets don't give great rates.

You will be charged a fee by the bank that changes your money, usually about 19-27 pesos, and unless your bank has a relationship with the Mexican bank, your bank will likely charge a \$2-\$3 fee too. So we prefer to change as much money as possible whenever we do it (6,000 to 8,000 pesos seems typical with most cruisers I've talked to), and the final exchange rate after the two sets of fees works out to about a few tenths of a peso less than the advertised rate.

The receipts never show the exchange rate you were given, so we find out what rate we got when we look at our bank account online after the fact. HSBC, Bancomer, Banamex, Santander and Scotiabank are in most cities.

Credit card fraud is rampant in Mexico. In one year we had five cases of fraud on three different credit cards. I guess it took us a while to learn our lesson. So (in our opinion) the bottom line is: Avoid using your credit card. Our last fraud was either at an Ensenada marina or at the main TelCel office in Ensenada, so even if you are dealing with an established, above-the-board big business, your card may get compro-

mised. Look up "ATM skimmers" or "credit card skimmers" online to learn more about some of the ways credit card fraud is accomplished, both at US bank ATM machines and abroad.

All that being said, it can still be helpful to have a credit card available for emergencies or for purchases where you

trust the merchant. Most credit cards charge a fee for changing the currency from pesos to US dollars. However, Capital One credit cards are terrific for all international travel because they do not charge any kind of a fee for changing money.

You will need lots of smaller bills when you are in smaller towns, i.e. 20-, 50- and 100-peso notes. We have found some places are challenged to make change when you hand them a 200-peso note (worth roughly \$20). Lots of 2-, 5- and 10-peso coins are also handy for tipping. If the ATM machine gives you a wad of 500-peso notes, go inside the bank and get some small ones.

Food & Provisioning

Warehouse Stores — There are some warehouse stores on the Mexican coast. Sam's Club is more prevalent in the coastal port towns than Costco. The only coastal Costcos are in Cabo San Lucas, Puerto Vallarta and Acapulco. The one in PV is very

difficult to get to, especially if you are staying in La Cruz, as there is no bus to it. The cab ride back to La Cruz from that Costco is about 100 pesos (\$7.50). Sam's Club is much more common in coastal Mexico (Manzanillo, Puerto Vallarta, Mazatlan and La Paz) and is relatively easy to reach in every town. Before buying or renewing your club card, check the Mexican locations online, as new Costcos and Sam's Clubs will continue to pop up.

Supermarkets — There are lots of big supermarkets in the major cities (Ensenada, La Paz, Loreto, San Carlos, Mazatlan, Puerto Vallarta, Manzanillo, Zihuatanejo). The Mexican chains are Soriana, Comercial Mexicana (which has a line of mammoth supermarkets called "MEGA") and Ley.




You may meet both locals and cruisers when shopping in 'tiendas'.

Walmart is in most of those cities too. If you need to do a big provisioning run, take the bus there and a cab back. Most cab rides are around 30 to 50 pesos (\$2.30-\$3.80). Negotiate

the fare before you hop in.

The selection and prices are all over the map, both in the warehouse stores and in the major supermarkets. American packaged products are often more expensive than in the US due to import taxes. Some brands have a big presence in Mexico and some are nonexistent. For instance, Kellogg's



Shopping at local markets can be lots of fun.

cereals are everywhere, some General Mills products are rebranded Nestle, a handful of Quaker cereals can be found and Post cereals don't exist at all. If you have certain products you can't live without, stock up before leaving the US. If you are willing to take the time in the bigger cities, you can find just about everything if you check each of the big supermarkets.

Soriana and Comercial Mexicana (Mega) both have club cards for frequent shoppers. It is easy to sign up for a card and you will accumulate points. Every so often it pays off. I've never fully grasped the subtleties of these cards, but a few times we've had a hundred or so pesos deducted from our grocery bill at the checkout counter.

It is customary to tip the bagger a few pesos for bagging

your groceries. I have heard rumors that they are not paid by the stores, but I don't know if this is really true. Also, we purchased two big insulated "cold bags" and keep some cold packs in our freezer. This helps keep the refrigerated items cold during the long trek back to the boat.

Public Markets — Many bigger towns have a Mercado Publico — a central public market. These usually take up nearly a city block and are enclosed with lots of booths for different vendors. The meat, fish, poultry and produce is brought in from the outlying farms. Prices aren't posted, so it's a great time to practice your Spanish numbers as you ask what different items cost. You bag what you want and pay the person near the booth's register. Often lots of other things are for sale — there might be a hat booth, a straw basket booth, a hardware booth, a broom booth, a DVD booth, etc. For us gringos, it can feel like a very third world experience, but it is

also very colorful and exciting.

Small Grocery Stores — In smaller towns, villages and on the back streets of the cities you'll find corner "tiendas"

Let Hydrovane sail you home safely.

WHAT IF...

- Autopilot fails
- Batteries down
- Engine won't start Crew incapacitated

NO WORRIES WITH HYDROVANE

Totally independent self-steering system and emergency rudder...

in place and ready to go.

ENJOY SHOWERS EVERYDAY!

ECH₂O Tec Watermakers

AC, DC, and belt driven systems from 8 to 1500 gallons per hour



Steering broken

• Rudder damaged

Jean and Stephanie on SV Le Letty, a Roberts 44 Ketch, in Barra de Navidad, Mexico. Hydrovane mounted with dinghy davits.



Joel on SV Compañera, a Tartan 3800, in La Paz, Mexico. Hydrovane mounted off-center to preserve the swim platform.



Hydrovane on a Hylas 44 in Paradise VIIIage Marina Neuvo Vallarta, Mexico.





 \geq 0

Z _ \ \

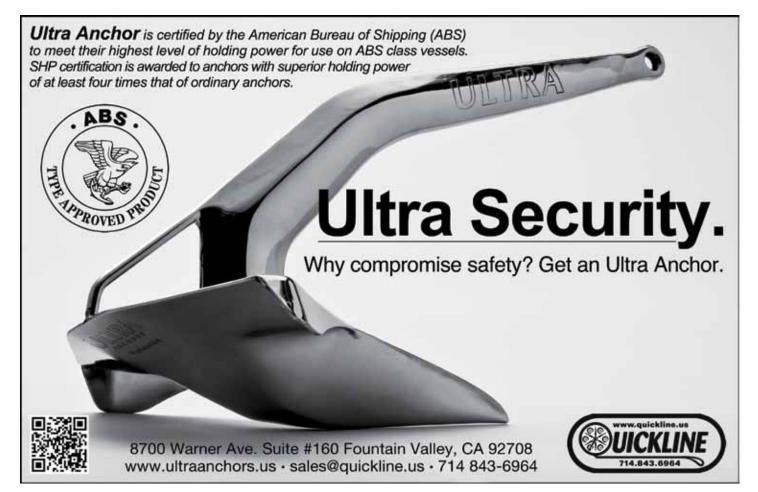
0

 \propto

W W W

SURVIVE YOUR DREAM

1-604-925-2660 info@hydrovane.com



or "abarrotes." These are small convenience stores and grocery stores that carry essentials. These little one-room shops usually have a few vegetables (onions, potatoes, tomatoes, and maybe a few others), lots of canned goods, bread, boxed milk, soaps, cold drinks, bottled water, beer and other basics. They are often called a "mini-super."

There are US-style convenience store chains as well. Oxxo is the most common convenience store chain. Similar to 7-11 or Circle K, it can be found on many city street corners. The



Basic marine products are now available in larger coastal cities.

beer breweries also have chains of convenience stores that sell their beer and other basics. Modelo, Pacifico and Tecate all have convenience stores. For Corona fans: Modelo makes Corona.

Dollar Stores — There are dollar stores in Mexico. The most common are Waldo's ("*Todo a un precio*" — "Everything at one price") and Solo Un Precio. Just like dollar stores in the US, they sell all kinds of cheap goodies.

Provisioning before leaving the US — Specialty items, from favorite toiletries to spices, sauces and condiments, may or may not be available in Mexico, so stock up on those before you leave. (See more on this subject at Emily's website: http://roadslesstraveled.us)

Provisioning in Mexico — Many big city supermarkets have a *gringo* section, and that is often stocked with Kirkland (Costco) brand items, although the prices are more than in the US. Breton crackers, fancy mustards and olives can often be found on these shelves. I've even seen peanut-butter pretzels.

Mexican dairy products are not the same as in the US. For some reason the fresh milk goes sour a lot faster — is it inferior processing, or does the US use more potent chemicals? Who knows? (Again, you'll find much more at Emily's site.)

Fresh fish is often a good choice. The Spanish names are different. Fish we have enjoyed immensely are cabrilla (bass) and sierra (Spanish mackerel), as well as dorado (mahi-mahi).

Pollo asado is grilled chicken sold at outdoor stands. This chicken is delicious. Choose a stand that has a crowd of Mexicans around it, and it will be tasty and safe to eat. A whole chicken is usually around 100 pesos (\$7.50) and you can also buy half and quarter chickens. They are often split along the sternum and laid out flat on the grill so they look like roadkill. They are sold with corn tortillas and often with delicious flavored rice. This is a terrific thing to buy prior to a long passage. You can nibble the chicken plain, make chicken salad or sandwiches, turn it into a stir-fry, or wrap

it in a tortilla with cheese and heat it up.

Tacos on the street are also a great way to go for cheap eats. A good price is about 8 to 20 pesos per taco (around \$0.60 to \$1.50). Two make a meal and three stuff you. They are served open so you can fill them with toppings and then roll them up yourself. Always choose places that are crowded with Mexicans. They know where the good food is.

Boat Parts — Because all Mexicans eat there is, of course,

an abundance of food to be had, even if it isn't quite what you're used to at home. But not many Mexicans own cruising boats, so finding parts for the boat is a challenge. Even finding simple tools and hardware is a challenge.

The best chandlery we've seen is Lopez Marine in La Paz. It is about the size of West Marine in San Diego. If they don't have it on the shelf they can order it for you from the US. Prices are 10% to 30% higher than in the US. All the other chandleries we visited in Mexico were fishing oriented and had few, if any, sailboat-specific parts. My eyes popped out of my head when I saw a snap shackle at Lopez Marine — it was the first I had seen since West Marine in

San Diego six months earlier, and we had been all over the Mexican coast at that point. $\$

The rule in Mexico for buying anything is: if you see and think you might want it someday, buy it, because you won't see it again. That goes for the humongous jar of Skippy peanut-butter and it goes for the gizmo-widget that looks as if it might come in handy in a crisis at sea.

Most hardware stores (*ferreterias*) are small one- or tworoom shops that carry a variety of general purpose tools and parts. The selection is often minimal and sometimes a bit weird. They may have 100 screws of one length and pitch, six of another, and none of any others. When you ask for an item they might hand you a dusty, opened box with something similar to what you want inside. You have to rely on your own ingenuity and creativity to make the best out of what



you find in these little places. That's what the Mexicans do, and they are extremely good at it.

Some hardware stores have specialties — the nuts-and-bolts-and-screws store, the tool store, etc. Little is available in stainless steel. Home Depot has a few stores in Mexico, and they are much the same as the stores in the US, but they don't sell things the Mexicans don't buy. Appliances are smaller; the selection of things like faucets is minimal. The major US auto parts stores like Napa Auto Parts are also common in Mexico. Again, patience, lots of walking, and creativity are key. Most store clerks will point you to another store if they don't have what you are looking for. You will get in lots of miles on foot.

In many ways we have had some of our best days getting to know the Mexicans and their culture when we wandered the back streets of different towns looking for a particular part. We might not have found the part, but we had a chance to practice our Spanish and experience a little of life in a culture that is very different from our own.

Major replacement parts can be brought into Mexico, but it is a complicated process that is heavily taxed. Some cities like La Paz have an enterprising person that will drive to the US and carry packages over the border for you for a fee (they avoid the import tax for you by not declaring the part at the border crossing). Otherwise, if the parts are shipped by a commercial shipper they have to go through customs in a major inland city (Mexico City or Guadalajara) and an import duty is imposed. We have not done either of these things, so I won't mislead you any further.

Wi-Fi Communications

Telcel Banda Ancha Amigo Alto 3G USB Modem — For internet access from the boat we found the TelCel USB modem to be very valuable. It uses the TelCel cell phone towers to operate, and there are cell towers wherever there is a good-sized town. It is a small stick that plugs into the computer's USB port. The first time you plug it in it will download some

Baja Ha-Ha cruisers head south from Bahia Santa Maria.

application software onto your computer. You run that software to make the USB modem connect to a cell tower.

TelCel (pronounced "Tell SELL") is owned by the world's richest man, Carlos Slim, but it is not a particularly easy device to buy or renew. The best way to get one is to go to a main "TelCel — Atención A Clientes" office building. These are huge buildings in major cities (Ensenada, La Paz, Cabo San Lucas, Mazatlan, PV, Manzanillo, Ixtapa). Inside (often upstairs) there is a row of 20 or so clerk windows, like you find at a huge bank or at the Department of Motor Vehicles. Don't bother with any of the small TelCel shops on the street. They are cell phone oriented and don't have what you need.

The big TelCel offices are run something like the Department of Motor Vehicles too: you tell the receptionist what product you are there for and she gives you a number. Then you stand in line for as much as an hour until a window opens up. Like the check-in process for entering Mexico, this whole process is ever evolving, but I will explain here what we have gone through to purchase and renew our TelCel Banda Ancha. It is just a guideline.

The product you want is the Banda Ancha Amigo Alto 3G. The 3G is pronounced "trays jeega," but the important thing is to get a clerk who speaks English. Once at the clerk's window, it will take a while for the paperwork to be processed. You will then be sent to a line to pay for it.

Your purchase should include both the USB modem and the first month's 500 pesos of upload/download. After you have paid (it might be handled in two transactions) you return to your clerk's window with the receipt and they give you the USB modem stick.

Before leaving the building, take out your laptop, plug in the stick and verify that it works. Look for the word *Idioma* (Language) in the software. It may be in the *Herramientas* (Tools) menu. By clicking *Idioma* you can set the language to English. If you can't get it working, ask for help and stick around until it does. Make a note of the cell phone number that has been assigned to your USB modem.

We got a Huawei modem stick and it works great. Other



cruisers like their Huawei stick too. Our first stick was a Nokia and the Macintosh implementation of its software couldn't go through the steps necessary to renew the account at the end of the month. A real headache. The stick lights up blue if it is a 3G connection and green otherwise. Much of the time it is green. The fastest connection I've seen is in La Paz and has a download speed of just under 2.5 Mbps and an upload speed of around 0.15 Mbps. To compare this to your current internet connection, go to http://www.speedtest. net and do the speed test. In most anchorages the download speed is more like 0.5 Mbps and upload is around 0.07 Mbps. Pretty pitiful, but it sure is better than nothing and it teaches you patience, a critical skill for cruising. Sitting in the cockpit, aiming the stick toward the cell tower and even holding the laptop overhead can all make a difference in the speed (I held our laptop overhead off and on for 45 minutes while we left Tenacatita during the March 2011 tsunami so we could get the latest news reports on how the waves were affecting the California coast. We had connectivity — of sorts--for six miles out). The cost is 500 pesos (~\$40) per month, and the USB modem stick is a few hundred pesos. You buy 500 pesos of access at a time and you get 3GB of combined uploads and downloads. You can buy more than one packet of 500 pesos, but they are distinct purchases and you should get a separate receipt for each. I found it best to stick to one month's advance payment at a time.

The 3GB of access is enough to send and receive email, surf the web, watch some YouTube and news videos, and access social media websites. If you spend a lot of time on YouTube or watching news videos or downloading large files you will use it up faster.

You can see your approximate usage in the Statistics tab in the TelCel software. For a more accurate accounting, especially if you access TelCel from more than one computer, you need to set up an account online. To do this go to http://www.mitelcel.com and create a NIP (password) to go along with the cell number of your modem. Once you have logged in you can go to "Internet TelCel" and click on "Consulta" see the exact amount you have used so far. On the right hand side bar under "Mi Cuenta" you can go to "Consulta tu Saldo" to see the balance of pesos in your account.

Whether or not you use all your 3GB, your account will expire after 30 days at a specific hour, minute and second (given in your online account). The communication between you and TelCel is handled through text messages in the software, and you will be notified when it expires. All the text messages are in Spanish, so a Spanish-English dictionary really helps. Or, you can copy the text from the message into the Google Translator (http://translate.google.com/) to get it translated into English.

In order to renew your service, you need to put more money in your account and then inform TelCel to apply it to another month of Amigo 3G access. This is a two-step process. You can put more money in your account any time by going to a chain market — such as Soriana, Comercial Mexicana (MEGA), Chedraui, Walmart, Oxxo — and asking the checkout person to put 500 pesos on your USB modem's cell phone number. Just show them the phone number and ask for 500 pesos to be put on your account.

Once the money is in your account you will get a text message in your TelCel software telling you it has been received. Activate it after the current month has expired, not before. To activate it, open the TelCel application on your computer and go to the TEXT tab (for Text Messages). In the "Send message

to:" field put: 5050. In the body of the message write: bat30 You will get a text message reply stating that the service has been restarted. It will also tell you the date and time the service expires. Or do it through your http://www.mitelcel.com account. You can also purchase air time with a credit card through www.mitelcel.com, but when I last tried it was not a secure credit card transaction.

Of course all this will probably change, so this is just an approximation of what to expect. Patience is key, but the reward is internet access from the boat. A lot of times the



Beautiful sunny days are the norm in Mexico — often with stunning sunsets. But hurricanes are a legitimate concern during summer months.

speed is not great. Sometimes the servers are down (and if so it will likely take until the next business day for them to be brought up again). However, something is better than nothing, and it's all part of the cultural experience of living in a foreign country.

The Cost of Cruising in Mexico

Everyone has a different budget, and everyone spends what they have. So it is impossible to say "it costs xyz to cruise in Mexico." However, I'll give a very rough idea of what some of the costs are that we have seen.

For us, keeping a boat in Mexico, living on it and sailing it six months a year, maintaining it, flying back and forth to it, insuring it and storing it when we're not there costs around \$13,000-\$14,000 per year. If we were on it full-time and didn't fly back and forth or store it, our annual cost would be around \$21,000-\$24,000.

Getting our boat ready to cruise - anchor system upgrade, watermaker installation, solar installation, dinghy & outboard, downwind sailing gear, safety gear, interior comfort stuff and small goodies cost about 20% of the purchase price.

Food — On average we found our food bill is about 90% of what it is in the US, slightly higher in the northern parts of Mexico and slightly lower in the southern parts. Beer is typically anywhere from 55 pesos a sixpack (\$4.25) for Pacifico/Modelo to 72 pesos a sixpack (\$5.50) for Bohemia Oscura (a darker more premium beer). Many grocery items are taxed 15%. American branded items seem expensive. For instance Listerine is 42 pesos (\$3.25) for a 16-oz bottle. Colgate toothpaste is 35 pesos but for the same size tube the Mexican brand called Fresca is 6 pesos. So it is all in how you shop.

Restaurants — We don't eat out much, but simple street food is cheap: 100 pesos (\$7.50) can buy each of us a meal and a drink. At the beach *palapa* bars (sitting under an um-

brella on a plastic chair in the sand) a beer is typically 12 pesos (\$0.95) in the far south and 25 pesos (\$1.95) farther north. Fine dining in the high end resorts is similar in price to comparable US restaurants.

Fuel — Fuel pricing is government-controlled so it can't swing up and down by huge amounts, and there is a tax on it. In addition, marinas charge a service fee for using their docks and that fee can be anywhere from 10% to 20%. So in the end our fuel costs in 2011 have averaged around \$3.10 to \$3.20 per gallon. You can't avoid the dock service fee by showing up with jerry jugs — the fee applies no matter how the fuel is delivered. Still it's not a bad deal, as diesel in Arizona is running around \$3.65 per gallon now at the end of 2011.

We use about half as much fuel per month while cruising as we do while RVing. This may sound surprising, but we drive our truck in the US less than some people might expect and we motor our sailboat in Mexico more than we ever expected. On the boat we burn about 2/3 to 3/4 of a gallon of fuel per hour, and we traveled from San Diego down to Zihuatanejo, up to San Carlos, and back down to Puerto Vallarta in a year. Our monthly fuel cost during that time was somewhere around \$250.

Marinas — Marina costs are typically \$30-\$60 per night and \$600-\$1,000 per month for a 45-ft slip. Some marinas discount the price slightly after 3 days or a week. Most offer a monthly rate, although both the popular Marina Riviera



Mexico has some excellent, top-notch marinas, but they're not cheap. See here is the Paradise Village Marina near Puerto Vallarta.

Nayarit (La Cruz in Banderas Bay) and swank Paradise Village (Nuevo Vallarta in Banderas Bay) charge around \$30 per day in winter no matter how many days you stay (\$0.60 to \$0.65 per foot per day plus tax). Rates drop in the summer. We paid \$565/month for a slip in Marina San Carlos for the summer of 2011. Paradise Village offers a summertime 5-month pre-paid contract rate of \$0.38 per foot per day plus 15% tax. Marinas in Mazatlan had summer rates of \$0.24 per foot (plus tax). The Fonatur/Singlar government-run marinas are less than the private marinas, but they have been raising their prices significantly in 2011. If you wanted to spend half your cruising time in marinas and had a 40-45' monohull, a comfortable budget figure would be around \$400 per month. This would allow for some shorter stays and some month-long stays.

Boat Services — Having the bottom cleaned by a diver

Pacific Puddle Jump



Where should you go after exploring Mexico?

Many cruisers choose to head west with the Pacific Puddle Jump Rally. It's an annual springtime migration of sailboats that set sail from various points on the west coast of the Americas, all bound for French Polynesia.

Because this 3,000-mile crossing is one of the most ambitious passages in the realm of cruising, Little 39 gives it in-depth coverage every year, both in print and online. And we work with Tahitian partners to put on a splendid three-day event in late June to celebrate the fleet's safe arrival.

Learn more about this annual westward migration at www.pacificpuddlejump.com



Sails from Around the World, Recycled in Maine.



We trade bags for Sails! Contact christa@seabags.com for info on our sail trade program.

Made in Maine - New Office in San Diego (888) 210-4244 www.seabags.com

MEXICO CRUISERS STEP ONE:



MAKE A RESERVATION AT MARINA EL CID FIVE STARS FULL SERVICE MARINA MAZATLAN

You'll get such a great "impression" from our marina services and beaches, you may never leave!

El Cid.
RESORTS

www.elcidmarinas.com

011-52 (669) 916-3468 marinaelcidmazatlan@elcid.com.mx

RIGGING FOR PACIFIC VOYAGERS



Problem solving and discount mail order are our specialities.

Perfect, Made-to-Spec Rigging:

Standing and running rigging, lifelines, furling gear, winches, line, windlasses, travelers, wire and terminals, blocks, vangs, and much more.

email: sail@riggingonly.com (508) 992-0434

www.riggingandhardware.com

Need crew for the trip down to San Diego?

For the Baja Ha-Ha and beyond?

This is the place to find them:

Latitude 38's Online Crew List

www.latitude38.com

Free as the wind!
View the listings or create one of your own.

generally costs about \$1 per foot. Having the boat washed is the same. We got the hull waxed in San Carlos for 700 pesos (\$53). If you use dive tanks to clean the bottom yourself and don't have a compressor, it generally costs about 100 pesos (\$7.50) to have one tank refilled at a dive shop (and you have to lug it there).

Boat Insurance — Insurance varies a lot by boat age, sailing experience, where you keep your boat during hurricane season and whether you go south of Acapulco. Keeping our boat in San Carlos during hurricane season, staying north of Acapulco the whole season, and having plenty of sailling experience, insuring our newer boat costs \$1,600 per year.

What to do During Hurricane Season

Starting in February people begin discussing their summer plans. The marinas in Puerto Vallarta, Mazatlan, La Paz and San Carlos are popular, as is dry storage in La Paz, Loreto and San Carlos/Guymas, and other spots as well. Some marinas offer significant summer discounts, especially when pre-paid. We left our boat in San Carlos in the water for 3 months and were shocked to return and find that everything was just as we left it. A quick boat wash and bottom cleaning and the boat was ready to sail away. Some people who left their boats for six months in dry storage in Loreto and San Carlos reported having to clean a lot of dust off the deck (and some inside).

San Carlos is a popular option for people from Arizona. The bus line Tufesa (this is the link for Bus Schedules) leaves from Guaymas and goes to 27th St. and McDowell in Phoenix. The "Especial" bus trip from San Carlos to Phoenix is \$61 per person and takes 10-11 hours if you take the regular day-time bus. It stops in 4 or 5 towns in Mexico plus the military checkpoint, the border crossing and again in Tucson. The buses are regular Greyhound style buses used for 2-4 hour trips in the US.

The "Ejecutivo" overnight bus is \$81 and takes just 8-9 hours and is a much better option. It stops in two towns in Mexico plus the military checkpoint, border crossing and again in Tucson. The buses are very luxurious. There are only three seats per row, two on one side and one on the other. I found them wide enough to curl up in and try to sleep. Bring layers because the buses can be heavily air-conditioned. Our driver in the US was kind enough to turn off the a/c (we were two of three people on the bus). Our driver in Mexico had an attitude and refused to turn it off (even though the driver's cab is separate and has its own thermostat...). The buses are theoretically equipped with Wi-Fi and electricity. On the US side the driver turned on the electricity so we could run the laptop from its charger cable. On the Mexican side the driver refused to! The Wi-Fi never worked on either side. But it was still a very cool bus ride.

The bus depot in Phoenix is in an unsafe area. If you are there at night stay close to the terminal. Taxi cabs come to meet the buses.

On Emily's site you'll find additional insights about living in Mexico including: what clothes to bring, the lowdown on bugs; dinghy and outboard theft and more. And she also discusses in depth a variety of goodies and gadgets to consider bringing along such as a portable SSB radio, a Wi-Fi booster, GMR (walkie-talkie) radios; sun shades, screens and fans; a super siphon hose; and electronic Spanish-English dictionary; LED lighting upgrades; and more.

A Latitude 38 Addendum:

Most Common 1st-Timer Mistakes

Wrongful Anchoring — The two main causes of faulty anchoring, which lead to anxiety and sleepless nights, are: inadequate equipment and poor technique.


As Einstein noted, everything is relative. So what looks like an enormous anchor and monster rode sitting on a shelf in a chandlery looks like toy stuff when trying to hold a 12-ton boat off a lee shore in a 40-knot blow. Within your cruising budget, there are items you can skimp on, but anchors and rodes should not be among them. Buy big and buy extra. And don't forget the windlass and chafe gear.

The good news about Mexico is that other than at Cabo, where the outer harbor is an uphill sand bottom, and La Paz, where the famous tidal waltz has boats drifting about in all directions, the anchoring conditions are generally very good.

Of course, even the biggest anchor and strongest rode won't do you any good if you don't know how to use them. Throwing the anchor and rode over the side in a bundle while still moving forward is a recipe for disaster. Such a mess will hold in light wind, but as soon as you go to sleep and the breeze comes up, you'll drag right through the fleet.

In most conditions, the proper anchoring technique is to back down at a slow but constant speed, getting the rode to lay out in a straight line. When you get the proper length down, you gradually increase your power in reverse, allowing the anchor to slowly dig in.

Reefing Madness — Far too many people sail to Mexico without having a 'clew' about how to properly reef or heave to. Reefing is essential for safety and comfort. And it's useless to practice at the dock, because it's an entirely different experience during a storm at night at sea. If you sail shorthanded, reefing at night is not a bad routine strategy. Sometimes folks heave-to even in light conditions just to catch some rest or a peaceful meal.



There is nothing like a planing dinghy.

Over-provisioning—There's not a significant food product you can't find in Cabo, La Paz, Mazatlan, Puerto Vallarta, Manzanillo or Acapulco. So why cruisers continue to load

SOUTHBOUND CRUISERS HEADQUARTERS

Everything you need at:

www.downwindmarine.com

THE CRUISER'S CHANDLERY

All the expertise you need at:
2804 Cañon Street
San Diego
(619) 224-2733

All the knowledge you seek: Fall Seminar Series

We know how to take care of cruisers – we've been there!

AND IF YOU FORGET ANYTHING – WE SHIP ANYWHERE!



THE CRUISER'S CHANDLERY PERFORMANCE SAILING GEAR

NOW TWO STORES IN ONE LOCATION!



up with a six-month supply of goods at Costco in San Diego is beyond us. The stuff takes up valuable storage space, overloads the boat, and goes to waste. Besides, there are great *mercados* — and Costcos and Sam's Clubs — all over Mexico.

Electrical Shortages — The majority of first-time cruisers greatly underestimate the electrical needs of all the new gear they've had installed. Transmitting on SSB, for example, can really drain a battery. So can refrigerators struggling in tropical heat and watermakers trying to filter the high salinity water of the Sea of Cortez. The only two solutions are to limit electrical consumption or increase capacity.

Dinghy Deficit — When cruising Mexico, your dinghy is not an indulgent toy, but your lifeline with both the shore and greater adventures. For some cruisers, it's their liferaft, too. In our opinion, you need a top-quality dinghy with an outboard powerful enough to plane while carrying the number of people in your crew. That means 6 hp for one, 7 hp for two, and 15 hp for three or four. A good dinghy and outboard combination is expensive, but if you take decent care of it, it should last for five years and still have good resale value. A serviceable second dinghy of some sort is a godsend for boats with larger crews.

Because you'll make so many landings in Mexico, you'll probably want dinghy wheels. You probably won't use the wheels anywhere else, but they're worth it for Mexico alone.

Health Kick — While the climate in Mexico is great for drinking, it's even better for the healthy outdoor life and getting yourself into better shape than you've been in years. We all know the formula: Walk a couple of miles a day, swim a mile a day, eat well and drink in moderation. And we all know the results: less weight, lower blood pressure, greater endurance, wilder sex, and better general health.

Make The Most Of Cruising — We suggest that everyone about to take off cruising prepare to take full advantage of the opportunities provided by the experience. In addition to getting your body into great shape, and doing the normal things such as sailing, diving, hiking, swimming and exploring, use the free time to expand your mind in other ways. Have mental goals, too.

While in Mexico, interact as much as possible with the locals, for they are wonderful people. One of the biggest surprises is how friendly and helpful most of the civil servants have become.

Where to After Mexico?

Most cruisers with open-ended timetables spend at least a year exploring Mexican waters. When they eventually head south along the Central American coast, there's much to see and do. But sooner or later they have to ask themselves the question, "Where to next?" Some continue on to Ecuador and the Galapagos Islands, but most either hang a left into the Caribbean — it's a 1,200-mile beat to the islands of the Lesser Antilles — or head west toward the South Pacific.

The Pacific Puddle Jump — The latter choice requires a 3,000-mile passage to the Marquesas Islands, a voyage we like to call the Pacific Puddle Jump. Because this is one of the longest, and therefore most challenging, crossings in the realm of cruising, *Latitude 38* dedicates a lot of ink to

reporting on each year's fleet, and we work with the Tahiti Tourism board to put on special events in the islands for arriving sailors, such as the Tahiti-Moorea Sailing Rendezvous (late June each year).

Latitude 38 also hosts annual Pacific Puddle Jump send-



At Papeete's public market you'll find everything from fresh fruit, fish and flowers to ukuleles.

off parties each winter at both Nuevo Vallarta and Balboa, Panama. Look for date announcements in Lectronic Latitude postings (www.latitude38.com) and on the official Pacific Puddle Jump website (www.pacificpuddlejump.com). On the website you'll also find fleet lists, photos, and annual recap articles on the passages of previous fleets.

Online registration for the upcoming Puddle Jump will begin in early December.

The Latitude 38 staff hopes you found this guide to be helpful as you enter the cruising lifestyle. If you find errors within the text, please bring them to our attention: editorial@latitude38.com

Mexican Ports of Entry are:

- Ensenada, Baja
- Cabo San Lucas, Baja
- La Paz, Baja
- Cedros, Baja
- San Carlos, Baja
- Loreto, Baja
- Santa Rosalia, Baja
- Guaymas, Sonora
- Topolobampo, Sinaloa

- Mazatlan, Sinaloa
- San Blas, Nayarit
- Chacala, Nayarit
- Manzanillo, Guerrero
- Zihuatanejo, Guerrero
- Acapulco, Guerrero
- Puerto Angel, Oaxaca
- Salina Cruz, Oaxaca

Principal Cruiser Nets Used by Mexico Cruisers

(Please Note: Some times and frequencies may have changed. Also, there may be additional nets for which we have no info here.)

The entire country of Mexico observes daylight saving time, which means you will be in the same time zone (Pacific) as San Diego until you reach Bahia Tortuga. From there until you reach a line between La Cruz and Puerto Vallarta, you will be the same as the Mountain Time Zone, and from there south to Z-town you will be in the Central Time Zone.

Below are listed the current times of the nets, given in UTC (ZULU) time. It's up to you to figure out what time zone you're in to get local time. Note also, that use of cruiser nets has changed substantially due to wide proliferation of HF email.



Time / UTC	Freq / kHz	Net Name
1330 Z daily	3.968 LSB	Sonrisa Net (Ham)
1530 Z daily	7192 LSB	Chubasco Net: (Ham) Monitors for emergency traffic at 1530.
1600 Z daily	7238	Baja Net (Ham)
1600 Z wkdays.	7233.5 LSB	Baja California Maritime Service Net (Ham): Forecasts San Diego to Puerto Vallarta, including Sea of Cortez. Weekdays only. Provides backup for AA6TP.
0055 Z daily	8.122	Southbound Net (SSB)
0200 Z daily	6516	Bluewater Net (SSB)
0230 Z daily	. 4051 - 4060 .	North Sea of Cortez Net (SSB)
0430 Z daily	4030 - 4024	Papagayo Net (SSB)
1400 Z daily	8122 / 8116	Amigo Net (SSB)
1600 Z daily	8104	Westbound Net (SSB)







www.marinadelapaz.com

Apdo. Postal 290, La Paz, 23000

Baja California Sur, Mexico



Contact Info for Major Mexican Marinas



Please Note: We've done our best to confirm all contact information listed here. Please advise us of errors or omissions.

advise us of errors or omissions.

Baja Naval, Ensenada, Baja

	.uuu, Duju
harbormaster	Rogelio Gregg
phone	011-52 (646)174-0020
fax	011-52 (646) 174-0028
boatyard email	guillermo@bajanaval.com
marina email	marina@bajanaval.com
website	www.bajanaval.com
	•

Club de Yates de Acapulco, Acapulco, Guerrero
harbormasterJose Marquez
phone......011-52 (744) 482-3859
emailnavegacion@clubdeyatesacapulco.com.mx

 Marina Cabo San Lucas, Cabo San Lucas, Baja harbormaster
 Darren Carey phone

 phone
 .011-52 (624) 173-9140

 fax
 .011-52 (624) 143-1253 or 54

 email
 .CSL@igymarinas.com

 website
 .www.cabomarina.com.mx

 Marina Coral Ensenada, Ensenada, Baja

 harbormaster
 Arnulfo 'Fito' Espinosa

 phone
 1 (866) 302-0066 from U.S. or

 011-52 (646) 175-0050

 fax
 011-52 (646) 175-0058

 email
 marina@hotelcoral.com or

 fito.espinoza@hotelcoral.com
 www.hotelcoral.com

Marina Dársena Santa Cz, Bahia de Huatulco, Oaxaca harbormaster......Capt. Eduardo de la Raya Foruezan

Approximate Distances in Nautical Miles:

San Diego to Turtle Bay3 Turtle Bay to	60
Bahia Santa Maria2	40
Bahia Santa Maria to Cabo1	80
Cabo to Los Frailes	45
Cabo to La Paz1	48
La Paz to Puerto Escondido	
(Loreto)1	40
Puerto Escondido (Loreto) to	
Bahia Concepcion1	05
Bahia Concepcion to San Carlos	
La Paz to Mazatlan2	30
Cabo to Mazatlan2	00
Mazatlan to Puerto Vallarta1	75
Cabo to Puerto Vallarta2	95
Puerto Vallarta to Manzanillo1	75
Manzanillo to Z-town1	90
Z-town to Acapulco1	15

• Ixtapa / Zihuatanejo • Acapulco Huatulco •

Manzanillo

phone......011-52 (958) 587-0726 or 1591

 Marina de La Paz, La Paz, Baja

 harbormaster
 Mary G. Shroyer

 phone
 011-52 (612) 122-1646

 fax
 011-52 (612) 125-5900

 email
 marinalapaz@prodigy.net.mx

 website
 www.marinadelapaz.com

 Marina El Cid,
 Mazatlan,
 Sinaloa

 harbormaster
 Gerónimo Cevallos

 phone
 .011-52 (669) 916-3468 x6598

 fax
 .011-52 (669) 916-6294

 email
 .gcevallos@elcid.com.mx

 website
 .www.elcid.com

 Marina Ixtapa, Ixtapa / Zihuatanejo, Guerrero harbormaster
 Lic. Elsa Zuñiga

 phone
 .011-52 (755) 553-0222

 fax
 .011-52 (755) 553-2365

 Marina Las Hadas, Manzanillo, Colima

 harbormaster
 Adrián Evidarte Ramos

 phone
 011-52 (314) 331-0101 ext.3706

 fax
 011-52 (314) 331-0125

 email
 hadas.marina@brisas.com.mx

 website
 www.brisas.com.mx

 Marina Mazatlan,
 Mazatlan,
 Sinaloa

 harbormaster
 Jaime Ruiz

 phone
 .011-52 (669) 916-7799

 fax
 .011-52 (669) 669-2937

 email
 .jaimeruiz@marina-mazatlan.com

 website
 .www.marina-mazatlan.com

 Marina San Carlos, San Carlos, Sonora

 harbormaster
 Kirsten Grossman de Zaragoza

 phone
 011-52-(622) 226-1061 or 1230

 fax
 (888) 792-9094

 email
 info@marinasancarlos.com

 website
 www.marinasancarlos.com

 Marina Seca, San Carlos, Sonora (dry storage)

 harbormaster
 Kirsten Grossman de Zaragoza

 phone
 011-52 (622) 226-1061

 fax
 011-52 (622) 226-1061 ext. 116

 email
 marinaseca@marinasancarlos.com

 website
 www.marinasancarlos.com

 Marina Vallarta, Puerto Vallarta, Jalisco

 harbormaster
 Sergio Bernal

 phone
 011-52 (322) 221-0275

 fax
 011-52 (322) 221-0722

 email
 marvta@prodigy.net.mx

 Marine Group Boat Works, San Jose del Cabo (& San Diego)

 (dry storage facility and boatyard)

 manager
 Michelle Kiely

 phone
 .619-600-5539, 01-52 (624) 105-6500

 fax
 .01-52 (624) 105-6506

 email
 .michelle@marinegroupbw.com

 website
 .www.marinegroupbw.com

 Puerto Los Cabos, Cabo San Lucas, Baja harbormaster

 Jim Effers

 phone
 .011-52 (624) 105-6028

 fax
 .011-52 (624) 105-6028

 email
 .marinainfo@puertoloscabos.com

 website
 .www.marinapuertoloscabos.com

Paradise Village Marina, Nuevo Vallarta, Nayarit harbormaster.......Dick Markie phone......011-52 (322) 226-6728 fax...........011-52 (322) 226-6728 email.......marina@paradisevillagegroup.com........dmarkie@paradisevillagegroup.com websitewww.paradisevillagegraprina.com

LAMME 38

Available Worldwide Online



Just because you're sailing off over the horizon is no reason to miss out on all the sailing news and photography in Latitude 38.

First, remember that every Monday, Wednesday and Friday we post news reports, photos and hot links on a wide variety of maritime topics on our free *Lectronic Latitude* Web pages. See www.latitude38.com.



Second, whether you're in Sri Lanka or
Silicon Valley, you can read and/or download the
entire magazine each month as a PDF eBook.
At www.latitude38.com you can access a single
issue for \$7 or order a monthly subscription for \$18.
All you need is a relatively fast connection
and a reasonably up-to-date computer.

www.latitude38.com

DESPACHO LA TRIPULACION QUE ATIENDE A LOS SERVICIOS DEL BARCO ESTA COMPUESTA POR EL PERSONAL QUE CONSTA EN ESTE AVISO

	NOMBRE	NACIONALIDAD	LIBRETA MAR	CARGO
No.	NAME	CITIZENSHIP	PASSPORT #	POSITION
1				
2				
3				
4				
5				
6				
7				
8				
9				
HAB	BIENDO CUMPLIDO	CON LOS REQUISITOS	S REGLAMENTARIC	OS DE LA

HAB	SIENDO CUMPLIDO C	ON LOS REQUISITOS	REGLAMENTARIC	S DE LA
EMB	BARCACION TIPO SPO	ORTIVA DENOMINAI	DA NAME	
NAC	CIONATIDAD	SE AUTORIZ	A EL ZARPE CON D	ESTIONO A
SAN DIEGO CA. CON VIRENCIA POR EL TERMIINO DE 10 DIAS CON				
TRIF	PULANTES INCLUSIV	E SU CAPITAN		
PTO.	. SAN CARLOS B.C.S.	A D	EL 2012	
		EL CAPITAN DE PU	ERTO	
		CAP. ALT. JOSE ZAT	ARAIN	



Notes





XXII REGATA INTERNACIONAL BAHIA DE BANDERAS

BANDERAS BAY REGATTA

VALLARTA, MEXICO 12-15 MARZO, 2014

The Premier Cruiser Regatta in Mexico Now in it's 22nd year!

September 1 - Online Registration Opens

November 15 - Early Bird Discounts Available:

- · Discounted Slips at Paradise Marina
- Discounted Rooms at Paradise Village Resort
- Discounted Event Tickets

March 10 - 09:00 Entries Close

March 11 - Welcome Cocktail Party at VYC

March 12 - Skippers Meeting / Start Your Heart Out & Spring Party

March 13 - Boat Parade / First Race & Tequila Party

March 14 - Second Race & Party at VYC

March 15 - Third Race & Awards Beach Party

HAPPY HOUR 5-7 Wednesday, Thursday & Friday

For information and registration: http://www.banderasbayregatta.com

